

ORDINANCE 2009-Or-
By Schiff
1st and 2nd Readings: 12/4/09

**Amending Title 20, Chapter 521 of the Minneapolis Code of Ordinances
relating to Zoning Code: Zoning Districts and Maps Generally.**

The City Council of The City of Minneapolis do ordain as follows:

Section 1. That Section 521.30 of the above-entitled ordinance be amended by changing the zoning districts for the parcels of land listed below and identified on Zoning District Plates 18, 23, 24, 25, 26, 27, and 28, pursuant to MS 462.357:

Property ID #	Address	Existing Primary Zoning	New Primary Zoning	TP Overlay (Add, Remove, or Keep Existing)	PO Overlay (Add, Remove, or Keep Existing)	IL Overlay (Add, Remove, or Keep Existing)
0302824220097	3015 LYNDALE AVE S	C2	C3A		Keep Existing	
0302824220098	3013 LYNDALE AVE S	C2	C3A		Keep Existing	
0302824220099	3009 LYNDALE AVE S	C2	C3A		Keep Existing	
0302824220100	611 LAKE ST W	C2	C3A		Keep Existing	
0302824220101	3001 LYNDALE AVE S	C2	C3A		Keep Existing	
0302824220109	3124 GARFIELD AVE	R2B	R4			
0302824220110	3128 GARFIELD AVE	R2B	R4			
0302824220111	3132 GARFIELD AVE	R2B	R4			
0302824220112	3136 GARFIELD AVE	R2B	R4			
0302824220113	3140 GARFIELD AVE	R2B	R4			
0302824220114	3144 GARFIELD AVE	R2B	R4			
0302824220115	3146 GARFIELD AVE	R2B	R4			
0302824220116	3145 LYNDALE AVE S	R2B	R4			
0302824220117	3141 LYNDALE AVE S	R2B	R4			
0302824220207	413 LAKE ST W	MULTI	C1			
0302824220214	3025 LYNDALE AVE S	C2	C3A		Keep Existing	
0302824220215	401 LAKE ST W	MULTI	C1			
0302824230001	600 32ND ST W	R2B	R4			
0302824230002	610 32ND ST W	R2B	R4			
0302824230003	612 32ND ST W	R2B	R4			
0302824230004	3149 LYNDALE AVE S	R2B	R4			
0302824230095	3200 GARFIELD AVE	R2B	R4			
0302824230096	3208 GARFIELD AVE	R2B	R4			
0302824230097	3212 GARFIELD AVE	R2B	R4			
0302824230098	3216 GARFIELD AVE	R2B	R4			
0302824230099	3220 GARFIELD AVE	R2B	R4			
0302824239004	3240 GARFIELD AVE	R2B	R4			
0402824130152	3325 HENNEPIN AVE	R2B	R3			
0402824130153	3321 HENNEPIN AVE	R5	R3			
0402824130154	3315 HENNEPIN AVE	R5	R3			
0402824130155	3311 HENNEPIN AVE	R5	R3			
0402824130156	3305 HENNEPIN AVE	R5	R3			
0402824130163	1412 34TH ST W	R5	R3			
0402824130164	1416 34TH ST W	R5	R3			
0402824130165	3345 HENNEPIN AVE	R5	R3			
0402824130166	3337 HENNEPIN AVE	R5	R3			
0402824130167	3335 HENNEPIN AVE	R2B	R3			
0402824130168	3331 HENNEPIN AVE	R2B	R3			
0402824130169	3327 HENNEPIN AVE	R2B	R3			
0402824120009	3013 EMERSON AVE S	R2B	R3			

Property ID #	Address	Existing Primary Zoning	New Primary Zoning	TP Overlay (Add, Remove, or Keep Existing)	PO Overlay (Add, Remove, or Keep Existing)	IL Overlay (Add, Remove, or Keep Existing)
0402824120010	3009 EMERSON AVE S	OR1	C2		Keep Existing	
0202824210071	3025 ELLIOT AVE	R2B	R3			
0202824210072	3021 ELLIOT AVE	R2B	R3			
0202824210073	3017 ELLIOT AVE	R2B	R3			
0202824210074	823 LAKE ST E	C2	C3A		Add	
0202824210075	819 LAKE ST E	C2	C3A		Add	
0202824210076	825 LAKE ST E	C2	C3A		Add	
0202824210080	3024 ELLIOT AVE	R2B	R3			
0202824210081	3028 ELLIOT AVE	R2B	R3			
0202824210082	3032 ELLIOT AVE	R2B	R3			
0202824210083	3036 ELLIOT AVE	R2B	R3			
0202824210084	3040 ELLIOT AVE	R2B	R3			
0202824210085	3044 ELLIOT AVE	R5	R3			
0202824210086	3046 ELLIOT AVE	R2B	R3			
0202824210087	3052 ELLIOT AVE	R2B	R3			
0202824210088	3045 CHICAGO AVE	OR1	R3			
0202824210089	3037 CHICAGO AVE	OR1	R3			
0202824210090	3033 CHICAGO AVE	OR1	R3			
0202824210091	3029 CHICAGO AVE	OR1	R3			
0202824210172	3045 10TH AVE S	R2B	R3			
0202824210173	3041 10TH AVE S	R2B	R3			
0202824210174	3037 10TH AVE S	R2B	R3			
0202824210175	3033 10TH AVE S	R2B	R3			
0202824210176	3029 10TH AVE S	R2B	R3			
0202824210177	3025 10TH AVE S	R2B	R3			
0202824210180	1015 LAKE ST E	MULTI	C3A		Add	
0202824210188	3015 CHICAGO AVE	C2	C3A		Add	
0202824220002	3013 PORTLAND AVE	OR1	OR2			
0202824220003	3015 PORTLAND AVE	OR1	OR2			
0202824220008	3018 CHICAGO AVE	OR1	R3			
0202824220009	3022 CHICAGO AVE	OR1	R3			
0202824210017	3012 11TH AVE S	R2B	R3	Keep Existing		
0202824210018	3016 11TH AVE S	R2B	R3	Keep Existing		
0202824210019	3020 11TH AVE S	R2B	R3			
0202824210020	3024 11TH AVE S	R2B	R3			
0202824210022	3021 10TH AVE S	R2B	R3			
0202824210023	3017 10TH AVE S	R2B	R3			
0202824210024	3015 10TH AVE S	R2B	R3			
0202824210025	3009 10TH AVE S	R2B	R3			
0202824210026	1001 LAKE ST E	C2	C3A		Add	
0202824210056	3024 10TH AVE S	R2B	R3			
0302824220021	3013 GRAND AVE	R5	R4			
0302824220026	3016 GRAND AVE	R6	R4			
0302824220027	3022 GRAND AVE	R5	R4			
0302824220028	3020 GRAND AVE	R5	R4			
0302824220029	3024 GRAND AVE	R5	R4			
0302824220030	3030 GRAND AVE	R5	R4			
0302824220031	3032 GRAND AVE	R5	R4			
0302824220032	3036 GRAND AVE	R5	R4			
0302824220033	3040 GRAND AVE	R5	R4			
0302824220034	404 31ST ST W	R5	R4			
0302824220035	410 31ST ST W	R5	R4			
0302824220036	3047 HARRIET AVE	R5	R4			
0202824210096	809 LAKE ST E	C2	C3A		Add	

Property ID #	Address	Existing Primary Zoning	New Primary Zoning	TP Overlay (Add, Remove, or Keep Existing)	PO Overlay (Add, Remove, or Keep Existing)	IL Overlay (Add, Remove, or Keep Existing)
0202824220099	3016 PARK AVE	R2B	OR2			
0202824220100	3020 PARK AVE	R2B	R3			
0202824220101	3024 PARK AVE	R2B	R3			
0202824220102	3028 PARK AVE	R2B	R3			
0202824220103	3032 PARK AVE	R2B	R3			
0202824220104	3034 PARK AVE	R2B	R3			
0202824220105	3040 PARK AVE	R2B	R3			
0202824220106	3041 OAKLAND AVE	R2B	R3			
0202824220107	3037 OAKLAND AVE	R2B	R3			
0202824220108	3033 OAKLAND AVE	R2B	R3			
0202824220109	3029 OAKLAND AVE	R2B	R3			
0202824220110	3025 OAKLAND AVE	R2B	R3			
0202824220111	3021 OAKLAND AVE	R2B	R3			
0202824220112	3017 OAKLAND AVE	R2B	OR2			
0202824220113	3016 OAKLAND AVE	R2B	OR2			
0202824220114	3020 OAKLAND AVE	R2B	R3			
0202824220115	3024 OAKLAND AVE	R2B	R3			
0202824220116	3030 OAKLAND AVE	R2B	R3			
0202824220117	3032 OAKLAND AVE	R2B	R3			
0202824220118	3036 OAKLAND AVE	R2B	R3			
0202824220119	3040 OAKLAND AVE	R2B	R3			
0202824220120	3041 PORTLAND AVE	R2B	R3			
0202824220121	3037 PORTLAND AVE	R2B	R3			
0202824220122	3033 PORTLAND AVE	R2B	R3			
0202824220123	3029 PORTLAND AVE	R2B	R3			
0202824220124	3025 PORTLAND AVE	R2B	R3			
0202824220125	3021 PORTLAND AVE	R2B	OR2			
0202824220126	3017 PORTLAND AVE	R2B	OR2			
0302824110115	3008 PORTLAND AVE	OR1	OR2			
0302824110116	3012 PORTLAND AVE	OR1	OR2			
0302824110117	3014 PORTLAND AVE	OR1	OR2			
0302824110118	3016 PORTLAND AVE	R2B	OR2			
0302824110119	3020 PORTLAND AVE	R2B	OR2			
0302824110001	3024 PORTLAND AVE	R2B	R3			
0302824110002	3028 PORTLAND AVE	R2B	R3			
0302824110003	3032 PORTLAND AVE	R2B	R3			
0302824110004	3036 PORTLAND AVE	R2B	R3			
0202824220128	3012 PARK AVE	OR1	OR2			
0202824220129	3015 OAKLAND AVE	OR1	OR2			
0202824220130	3011 OAKLAND AVE	OR1	OR2			
0202824220135	3010 OAKLAND AVE	OR1	OR2			
0202824220136	3014 OAKLAND AVE	OR1	OR2			
0202824220137	3044 PARK AVE	R2B	R3			
0202824220138	3045 OAKLAND AVE	R2B	R3			
0202824220141	3044 OAKLAND AVE	R4	R3			
0202824220142	3045 PORTLAND AVE	R2B	R3			
0202824220154	3024 CHICAGO AVE	OR1	R3			
0202824220155	3028 CHICAGO AVE	OR1	R3			
0202824220156	3034 CHICAGO AVE	OR1	R3			
0202824220157	3040 CHICAGO AVE	OR1	R3			
0202824220158	3044 CHICAGO AVE	OR1	R3			
0202824220159	3050 CHICAGO AVE	OR1	R3			
0202824220160	3049 COLUMBUS AVE	R2B	R3			
0202824220161	3045 COLUMBUS AVE	R2B	R3			

Property ID #	Address	Existing Primary Zoning	New Primary Zoning	TP Overlay (Add, Remove, or Keep Existing)	PO Overlay (Add, Remove, or Keep Existing)	IL Overlay (Add, Remove, or Keep Existing)
0202824220162	3041 COLUMBUS AVE	R2B	R3			
0202824220163	3037 COLUMBUS AVE	R2B	R3			
0202824220164	3033 COLUMBUS AVE	R2B	R3			
0202824220165	3029 COLUMBUS AVE	R2B	R3			
0202824220166	3027 COLUMBUS AVE	R2B	R3			
0302824110096	3017 3RD AVE S	R2B	OR2	Keep Existing		
0302824110097	3021 3RD AVE S	R2B	OR2	Keep Existing		
0302824110099	3016 CLINTON AVE	R2B	OR2			
0302824110100	3020 CLINTON AVE	R2B	OR2			
0302824110103	3017 CLINTON AVE	R2B	R3			
0302824110104	3021 CLINTON AVE	R2B	R3			
0302824110111	3025 4TH AVE S	I1	R3			
0202824210196	3020 10TH AVE S	R4	R3			
0202824220010	3021 COLUMBUS AVE	R2B	R3			
0202824220015	3008 COLUMBUS AVE	R2B	R3			
0202824220016	3012 COLUMBUS AVE	R2B	R3			
0202824220017	3016 COLUMBUS AVE	R2B	R3			
0202824220018	3020 COLUMBUS AVE	R2B	R3			
0202824220019	3024 COLUMBUS AVE	R2B	R3			
0202824220020	3028 COLUMBUS AVE	R2B	R3			
0202824220021	3032 COLUMBUS AVE	R2B	R3			
0202824220022	3036 COLUMBUS AVE	R2B	R3			
0202824220023	3040 COLUMBUS AVE	R2B	R3			
0202824220024	3044 COLUMBUS AVE	R2B	R3			
0202824220025	3048 COLUMBUS AVE	R2B	R3			
0202824220026	3045 PARK AVE	R2B	R3			
0202824220027	3041 PARK AVE	R2B	R3			
0202824220028	3037 PARK AVE	R2B	R3			
0202824220029	3033 PARK AVE	R2B	R3			
0202824220030	3029 PARK AVE	R2B	R3			
0202824220031	3025 PARK AVE	R2B	R3			
0202824220032	3021 PARK AVE	R2B	R3			
0202824220033	3017 PARK AVE	R2B	R3			
0202824220034	3013 PARK AVE	R2B	R3			
0202824220035	3009 PARK AVE	R2B	R3			
0202824210164	3026 11TH AVE S	R2B	R3			
0202824210165	3030 11TH AVE S	R2B	R3			
0202824210166	3036 11TH AVE S	R2B	R3			
0202824210167	3040 11TH AVE S	R2B	R3			
0202824210168	3042 11TH AVE S	R2B	R3			
0202824210169	3050 11TH AVE S	R2B	R3			
0202824210170	3052 11TH AVE S	R2B	R3			
0202824210171	3049 10TH AVE S	R2B	R3			
0202824210057	3028 10TH AVE S	R2B	R3			
0202824210058	3032 10TH AVE S	R2B	R3			
0202824210059	3036 10TH AVE S	R2B	R3			
0202824210060	3040 10TH AVE S	R2B	R3			
0202824210061	3044 10TH AVE S	R2B	R3			
0202824210062	3048 10TH AVE S	R2B	R3			
0202824210063	3052 10TH AVE S	R2B	R3			
0202824210064	3055 ELLIOT AVE	R2B	R3			
0202824210065	3049 ELLIOT AVE	R2B	R3			
0202824210066	3043 ELLIOT AVE	R2B	R3			
0202824210067	3041 ELLIOT AVE	R2B	R3			

Property ID #	Address	Existing Primary Zoning	New Primary Zoning	TP Overlay (Add, Remove, or Keep Existing)	PO Overlay (Add, Remove, or Keep Existing)	IL Overlay (Add, Remove, or Keep Existing)
0202824210068	3039 ELLIOT AVE	R2B	R3			
0202824210069	3033 ELLIOT AVE	R2B	R3			
0202824210070	3029 ELLIOT AVE	R2B	R3			
0302824110005	3040 PORTLAND AVE	R2B	R3			
0302824110006	3044 PORTLAND AVE	R2B	R3			
0302824110007	3048 PORTLAND AVE	R2B	R3			
0302824110009	3041 5TH AVE S	R2B	R3			
0302824110010	3037 5TH AVE S	R2B	R3			
0302824110011	3033 5TH AVE S	R2B	R3			
0302824110012	3029 5TH AVE S	R2B	R3			
0302824110013	3025 5TH AVE S	R2B	R3			
0302824110016	3032 5TH AVE S	R2B	R3			
0302824110017	3036 5TH AVE S	R2B	R3			
0302824110018	3040 5TH AVE S	R2B	R3			
0302824110025	3030 4TH AVE S	I1	R3			
0302824110026	3032 4TH AVE S	I1	R3			
0302824220074	607 LAKE ST W	C2	C3A		Keep Existing	
0302824220075	601 LAKE ST W	C2	C3A		Keep Existing	
0302824220076	3004 GARFIELD AVE	C2	C3A		Keep Existing	
0302824220077	3010 GARFIELD AVE	R5	R4			
0302824220081	3024 GARFIELD AVE	R5	R4			
0302824220082	3028 GARFIELD AVE	R5	R4			
0302824220083	3032 GARFIELD AVE	R5	R4			
0302824220084	3036 GARFIELD AVE	R5	R4			
0302824220085	610 31ST ST W	R5	R4			
0302824220086	606 31ST ST W	R5	R4			
0302824220087	600 31ST ST W	R5	R4			
0302824220088	612 31ST ST W	C2	C3A		Keep Existing	
0302824220089	3045 LYNDAL AVE S	C2	C3A		Keep Existing	
0302824220090	3039 LYNDAL AVE S	C2	C3A		Keep Existing	
0302824220091	3037 LYNDAL AVE S	C2	C3A		Keep Existing	
0302824220092	3033 LYNDAL AVE S	C2	C3A		Keep Existing	
0302824220095	3023 LYNDAL AVE S	C2	C3A		Keep Existing	
3502924340139	2851 ELLIOT AVE	I1	R1A			
3502924340140	2905 11TH AVE S	R2B	R5			
3502924349001	2900 11TH AVE S	C3A	C3A		Add	
3502924430001	2853 12TH AVE S	I1	R1A			
0302824110027	3040 4TH AVE S	I1	R3			
0302824110028	3049 CLINTON AVE	R2B	R3			
0302824110029	3045 CLINTON AVE	R2B	R3			
0302824110030	3041 CLINTON AVE	R2B	R3			
0302824110031	3035 CLINTON AVE	R2B	R3			
0302824110032	3027 CLINTON AVE	R2B	R3			
0302824110033	3025 CLINTON AVE	R2B	R3			
0302824110034	3024 CLINTON AVE	R2B	OR2			
0302824110035	3028 CLINTON AVE	R2B	R3			
0302824110036	3034 CLINTON AVE	R2B	R3			
0302824110037	3036 CLINTON AVE	R2B	R3			
0302824110038	3040 CLINTON AVE	R2B	R3			
0302824110039	3044 CLINTON AVE	R2B	R3			
0302824110040	3048 CLINTON AVE	R2B	R3			
0302824110041	310 31ST ST E	R2B	R3			
0302824110042	3049 3RD AVE S	R2B	R3			
0302824110043	3045 3RD AVE S	R2B	R3			

Property ID #	Address	Existing Primary Zoning	New Primary Zoning	TP Overlay (Add, Remove, or Keep Existing)	PO Overlay (Add, Remove, or Keep Existing)	IL Overlay (Add, Remove, or Keep Existing)
0302824110046	3033 3RD AVE S	R2B	R3			
0302824110047	3029 3RD AVE S	R2B	R3			
0302824110048	3025 3RD AVE S	R2B	OR2			
0302824110198	3029 4TH AVE S	I1	R3			
0302824119000	416 31ST ST E	R4	R3			
0302824110221	3017 4TH AVE S	I1	R3			
0302824120005	3018 3RD AVE S	OR1	OR2			
0302824120006	3020 3RD AVE S	OR1	OR2			
0302824120007	3024 3RD AVE S	R2B	OR2			
0302824120008	3028 3RD AVE S	R2B	R3			
0302824120009	3032 3RD AVE S	R2B	R3			
0302824120010	3036 3RD AVE S	R2B	R3			
0302824120014	3045 2ND AVE S	R2B	R3			
0302824120015	3043 2ND AVE S	R2B	R3			
0302824120016	3037 2ND AVE S	R2B	R3			
0302824120168	212 31ST ST E	R2B	R3			
0302824120169	3046 3RD AVE S	R2B	R3			
0302824110229	3037 3RD AVE S	R2B	R3			
0302824110228	3041 3RD AVE S	R2B	R3			
0302824210007	3015 PLEASANT AVE	R5	R4			
0302824210008	3019 PLEASANT AVE	R5	R4			
0302824210009	3020 PILLSBURY AVE	R5	R4			
0302824210010	3018 PILLSBURY AVE	R5	R4			
0302824210015	3023 PLEASANT AVE	R5	R4			
0302824210016	3027 PLEASANT AVE	R5	R4			
0302824210017	3035 PLEASANT AVE	R5	R4			
0302824210018	214 31ST ST W	R5	R4			
0302824210019	216 31ST ST W	R5	R4			
0302824210020	3043 PLEASANT AVE	R5	R4			
0302824210021	3045 PLEASANT AVE	R5	R4			
0302824210022	3044 PILLSBURY AVE	R5	R4			
0302824210023	212 31ST ST W	R5	R4			
0302824210024	3042 PILLSBURY AVE	R5	R4			
0302824210025	3036 PILLSBURY AVE	R5	R4			
0302824210026	3032 PILLSBURY AVE	R5	R4			
0302824210027	3024 PILLSBURY AVE	R5	R4			
0302824219000	1 LAKE ST W	C2	C3S			
0302824220003	3008 PLEASANT AVE	R5	R4			
0302824220004	3012 PLEASANT AVE	R5	R4			
0302824220005	3016 PLEASANT AVE	R5	R4			
0302824220006	3018 PLEASANT AVE	R5	R4			
0302824220007	3024 PLEASANT AVE	R5	R4			
0302824220008	3030 PLEASANT AVE	R5	R4			
0302824220009	3036 PLEASANT AVE	R5	R4			
0302824229004	3038 PLEASANT AVE	R5	R4			
0302824229003	3044 PLEASANT AVE	R5	R4			
0302824220012	3045 GRAND AVE	R5	R4			
0302824220013	3043 GRAND AVE	R5	R4			
0302824220014	3033 GRAND AVE	R5	R4			
0302824220015	3031 GRAND AVE	R5	R4			
0302824220016	3029 GRAND AVE	R5	R4			
0302824220017	3027 GRAND AVE	R5	R4			
0302824220020	3017 GRAND AVE	R5	R4			
0302824220037	3045 HARRIET AVE	R5	R4			

Property ID #	Address	Existing Primary Zoning	New Primary Zoning	TP Overlay (Add, Remove, or Keep Existing)	PO Overlay (Add, Remove, or Keep Existing)	IL Overlay (Add, Remove, or Keep Existing)
0302824220038	3043 HARRIET AVE	R5	R4			
0302824220039	3041 HARRIET AVE	R5	R4			
0302824220040	3033 HARRIET AVE	R5	R4			
0302824220041	3027 HARRIET AVE	R5	R4			
0302824220042	3023 HARRIET AVE	R5	R4			
0302824220043	3021 HARRIET AVE	R5	R4			
0302824220044	3017 HARRIET AVE	R5	R4			
0302824220045	3015 HARRIET AVE	R5	R4			
0302824220046	3013 HARRIET AVE	R5	R4			
0302824220047	429 LAKE ST W	MULTI	C2			
0302824220052	3016 HARRIET AVE	R5	R4			
0302824220053	3020 HARRIET AVE	R5	R4			
0302824220054	3024 HARRIET AVE	R5	R4			
0302824220055	3030 HARRIET AVE	R5	R4			
0302824220056	3032 HARRIET AVE	R5	R4			
0302824220057	3036 HARRIET AVE	R5	R4			
0302824220058	3040 HARRIET AVE	R5	R4			
0302824220059	3044 HARRIET AVE	R5	R4			
0302824220060	512 31ST ST W	R5	R4			
0302824220061	518 31ST ST W	R5	R4			
0302824220062	3037 GARFIELD AVE	R5	R4			
0302824220063	3033 GARFIELD AVE	R5	R4			
0302824220064	3029 GARFIELD AVE	R5	R4			
0302824220065	3025 GARFIELD AVE	R5	R4			
0302824220066	3023 GARFIELD AVE	R5	R4			
0302824220067	3017 GARFIELD AVE	R5	R4			
0302824220068	3013 GARFIELD AVE	R5	R4			
0302824220096	3017 LYNDALE AVE S	C2	C3A		Keep Existing	
0302824239006	3236 GARFIELD AVE	R2B	R4			
0302824230103	3250 GARFIELD AVE	R2B	R4			
0302824230105	3247 LYNDALE AVE S	R5	R4			
0302824239008	3241 LYNDALE AVE S	R5	R4			
0302824230107	3237 LYNDALE AVE S	R5	R4			
0302824230108	3233 LYNDALE AVE S	R5	R4			
0302824230109	3225 LYNDALE AVE S	R5	R4			
0302824230110	3219 LYNDALE AVE S	R5	R4			
0302824230111	3215 LYNDALE AVE S	R5	R4			
0302824230112	3207 LYNDALE AVE S	R5	R4			
0302824230113	3201 LYNDALE AVE S	R5	R4			
0302824230114	613 32ND ST W	R5	R4			
0302824220219	3014 GARFIELD AVE	R5	R4			
0302824220220	3020 GARFIELD AVE	R5	R4			
0302824220223	3025 GRAND AVE	R5	R4			
0402824240015	3216 HENNEPIN AVE	R2B	OR1			
0402824240016	3220 HENNEPIN AVE	R2B	OR1			
0402824240017	3224 HENNEPIN AVE	R2B	OR1			
0402824240100	3228 HENNEPIN AVE	R2B	OR1			
0402824240101	3232 HENNEPIN AVE	R2B	OR1			
0402824240102	3236 HENNEPIN AVE	R2B	OR1			
0402824240104	3244 HENNEPIN AVE	R2B	OR1			
0402824240105	3248 HENNEPIN AVE	R2B	OR1			
0402824240106	3254 HENNEPIN AVE	R2B	OR1			
0402824240114	1433 33RD ST W	R2B	R3			
0402824240115	3300 HENNEPIN AVE	R2B	R3			

Property ID #	Address	Existing Primary Zoning	New Primary Zoning	TP Overlay (Add, Remove, or Keep Existing)	PO Overlay (Add, Remove, or Keep Existing)	IL Overlay (Add, Remove, or Keep Existing)
0402824240116	3304 HENNEPIN AVE	R2B	R3			
0402824240117	3308 HENNEPIN AVE	R2B	R3			
0402824240118	3312 HENNEPIN AVE	R2B	R3			
0402824110007	30121/2 LYNDAL AVE S	C2	C3A		Keep Existing	
0402824110008	3012 LYNDAL AVE S	C2	C3A		Keep Existing	
0402824110009	3016 LYNDAL AVE S	C2	C3A		Keep Existing	
0402824110010	3020 LYNDAL AVE S	C2	C3A		Add	
0402824110011	3034 LYNDAL AVE S	C2	C3A		Add	
0402824110012	3036 LYNDAL AVE S	C1	C3A		Add	
0402824110013	3040 LYNDAL AVE S	C1	C3A		Add	
0402824110014	3045 ALDRICH AVE S	C1	R4			
0402824110015	3041 ALDRICH AVE S	C1	R4			
3302924340107	1420 THE MALL	MULTI	R1A		Remove	
3402924320146	2617 LYNDAL AVE S	OR1	OR2			
3402924320147	2613 LYNDAL AVE S	OR1	OR2			
3402924320148	2609 LYNDAL AVE S	OR1	OR2			
3402924330001	2855 HENNEPIN AVE	MULTI	R1A			
3402924330002	2828 HARRIET AVE	I1	R3			
3402924330003	2832 HARRIET AVE	I1	R3			
3402924330004	2834 HARRIET AVE	I1	R3			
3402924330005	2845 GARFIELD AVE	MULTI	R1A			
3402924330007	2829 GARFIELD AVE	R2B	R3			
3402924330008	2828 GARFIELD AVE	R2B	R5		Add	
3402924330009	2833 LYNDAL AVE S	C3A	C3A		Add	
3402924330011	2829 LYNDAL AVE S	C3A	C3A		Add	
3402924339000	2800 PLEASANT AVE	R5	R3			
3502924440114	2805 BLOOMINGTON AVE	R2B	R5			
3502924440115	2809 BLOOMINGTON AVE	R2B	R5			
3502924440116	2813 BLOOMINGTON AVE	R2B	R5			
3502924440117	2819 BLOOMINGTON AVE	R2B	R5			
3502924440118	2821 BLOOMINGTON AVE	R2B	R5			
3502924440119	2825 BLOOMINGTON AVE	R2B	R5			
3502924340118	2818 11TH AVE S	R2B	R5			
3502924340117	2812 11TH AVE S	R2B	R5			
3502924340119	2840 12TH AVE S	R2B	R3			
3502924330234	2855 PARK AVE	MULTI	R4			
3502924430002	2853 13TH AVE S	I1	R1A			
3502924430003	2853 14TH AVE S	R2B	R1A			
3502924330099	2929 COLUMBUS AVE	R2B	R6			
3502924330100	2931 COLUMBUS AVE	R2B	R6			
3502924330101	2935 COLUMBUS AVE	R2B	R6			
3502924330102	2939 COLUMBUS AVE	R2B	R6			
3502924330103	720 LAKE ST E	C2	C3A		Add	
3502924330104	2926 CHICAGO AVE	C1	C3A		Add	
3502924330105	2928 CHICAGO AVE	C1	C3A		Add	
3502924330106	2930 CHICAGO AVE	C1	C3A		Add	
3502924330107	2932 CHICAGO AVE	C1	C3A		Add	
0402824110089	3008 COLFAX AVE S	OR1	C2		Keep Existing	
0402824110090	3012 COLFAX AVE S	R2B	R3			
0402824110091	3016 COLFAX AVE S	R2B	R3			
0402824110092	3020 COLFAX AVE S	R2B	R3			
0402824110093	3023 DUPONT AVE S	R2B	R3			
0402824110094	3017 DUPONT AVE S	R2B	R3			
0402824110095	3015 DUPONT AVE S	R2B	R3			

Property ID #	Address	Existing Primary Zoning	New Primary Zoning	TP Overlay (Add, Remove, or Keep Existing)	PO Overlay (Add, Remove, or Keep Existing)	IL Overlay (Add, Remove, or Keep Existing)
0402824210018	3016 HOLMES AVE	MULTI	R4	Add	Remove	
0402824210026	3021 IRVING AVE S	R4	R3			
0402824120044	3021 FREMONT AVE S	R2B	R3			
0402824120045	3017 FREMONT AVE S	R2B	R3		Remove	
0402824120053	3016 FREMONT AVE S	R3	R4		Remove	
0402824120054	3020 FREMONT AVE S	R3	R4			
0402824110187	717 LAKE ST W	C2	C3A		Keep Existing	
0402824110004	3006 LYNDALE AVE S	C2	C3A		Keep Existing	
0402824110006	3008 LYNDALE AVE S	C2	C3A		Keep Existing	
0402824110021	3013 ALDRICH AVE S	R5	R4			
0402824110022	3013 ALDRICH AVE S	R5	R4			
0402824110023	3013 ALDRICH AVE S	R5	R4			
0402824110024	3013 ALDRICH AVE S	R5	R4			
3202924430001	2915 DEAN PKWY	R6	R5			
0502824220033	3811 31ST ST W	R4	R6			
0502824220035	3430 LIST PL	R4	R6			
0502824229000	3012 LAKESHORE DR	R5	R6			
0502824229001	3012 LAKE SHORE DR	R5	R6			
0502824229002	3054 LAKESHORE DR	R5	R6			
0502824229003	3013 LAKE SHORE DR	R5	R6			
3202924330146	2921 CHOWEN AVE S	R1	R3			
3202924330157	3518 CHOWEN PL	R1	R3			
3202924330159	3506 ST LOUIS AVE	R1	R3			
3302924140167	2536 LYNDALE AVE S	R6	OR2			
3502924330094	2930 COLUMBUS AVE	R2B	R6			
3502924330095	2934 COLUMBUS AVE	R2B	R6			
3502924330096	2938 COLUMBUS AVE	R2B	R6			
3502924330108	2940 CHICAGO AVE	C1	C3A		Add	
3502924330109	2942 CHICAGO AVE	C2	C3A		Add	
3502924330112	2812 OAKLAND AVE	R2B	R5			
0402824110039	3012 ALDRICH AVE S	R2B	R4			
0402824119007	3018 ALDRICH AVE S	R2B	R4			
0402824119008	3019 BRYANT AVE S	R2B	R4			
0402824110042	3013 BRYANT AVE S	R2B	R4			
0402824110050	3012 BRYANT AVE S	R2B	R3			
0402824110051	3016 BRYANT AVE S	R2B	R3			
0402824110052	3020 BRYANT AVE S	R2B	R3			
0402824110053	3021 COLFAX AVE S	R2B	R3			
0402824110054	3017 COLFAX AVE S	R2B	R3			
0402824110055	3015 COLFAX AVE S	R2B	R3			
0402824120127	3105 HENNEPIN AVE	C1	C1		Remove	
0402824210170	3140 HENNEPIN AVE	R4	OR1			
0402824210177	1505 LAKE ST W	MULTI	C1		Add	
0502824210243	3421 LAKE ST W	MULTI	C3S			
0502824229006	3040 LAKE SHORE DR	R5	R6			
0502824220127	3100 DREW AVE S	MULTI	R1A			
3102923310017	2653 37TH AVE S	I1	R1A			
0402824110184	711 LAKE ST W	C2	C3A		Keep Existing	
0402824110185	701 LAKE ST W	C2	C3A		Keep Existing	
0402824110186	705 LAKE ST W	C2	C3A		Keep Existing	
0402824120004	3012 DUPONT AVE S	R2B	R3			
0402824120005	3016 DUPONT AVE S	R2B	R3			
0402824120006	3020 DUPONT AVE S	R2B	R3			
0402824120007	3021 EMERSON AVE S	R2B	R3			

Property ID #	Address	Existing Primary Zoning	New Primary Zoning	TP Overlay (Add, Remove, or Keep Existing)	PO Overlay (Add, Remove, or Keep Existing)	IL Overlay (Add, Remove, or Keep Existing)
0402824120008	3017 EMERSON AVE S	R2B	R3			
0402824120188	3008 EMERSON AVE S	MULTI	C2		Add	
0402824120193	3022 EMERSON AVE S	MULTI	R3			
0402824120194	3024 EMERSON AVE S	R2B	R3			
0402824210027	3017 IRVING AVE S	R4	R3			
0402824210034	3012 IRVING AVE S	R4	R3		Remove	
0402824210035	3016 IRVING AVE S	R4	R3			
0402824210036	3020 IRVING AVE S	R4	R3			
0402824210039	3013 JAMES AVE S	R4	R3			
0402824210069	3025 HUMBOLDT AVE S	R2B	R2B		Remove	
0402824210083	3106 HENNEPIN AVE	R4	OR1		Remove	
0402824210084	3112 HENNEPIN AVE	R4	OR1			
0402824210085	3114 HENNEPIN AVE	R4	OR1			
0402824219004	3120 HENNEPIN AVE	R4	OR1			
0402824219005	3128 HENNEPIN AVE	R4	OR1			
0402824210168	3132 HENNEPIN AVE	R4	OR1			
0402824210169	3136 HENNEPIN AVE	R4	OR1			
0402824229004	3016 JAMES AVE S	R4	R3			
0402824220007	3020 JAMES AVE S	R4	R3			
0402824220008	3021 KNOX AVE S	R4	R3			
0402824220009	3017 KNOX AVE S	R4	R3			
0402824220010	3015 KNOX AVE S	R4	R3			
0402824220017	3012 KNOX AVE S	R4	R3			
0402824220018	3016 KNOX AVE S	R4	R3			
0402824220019	3020 KNOX AVE S	R4	R3			
0402824220020	3021 CALHOUN PKWY E	R4	R3			
0402824220021	3017 CALHOUN PKWY E	R4	R3			
0402824229005	3015 CALHOUN PKWY E	R4	R3			
0402824220023	3009 CALHOUN PKWY E	R4	R1			
0402824220024	1827 LAKE ST W	R4	R1			
0402824229001	3012 JAMES AVE S	R4	R3			
0402824310011	3400 HENNEPIN AVE	R2B	R3			
0402824310012	3404 HENNEPIN AVE	R2B	R3			
0402824310013	3408 HENNEPIN AVE	R2B	R3			
0402824310014	3412 HENNEPIN AVE	R2B	R3			
0402824310015	3416 HENNEPIN AVE	R2B	R3			
0402824310016	3420 HENNEPIN AVE	R2B	R3			
0402824310017	3424 HENNEPIN AVE	R2B	R3			
0402824310018	3428 HENNEPIN AVE	R2B	R3			
0402824310019	3432 HENNEPIN AVE	R2B	R3			
0402824310020	3436 HENNEPIN AVE	R2B	R3			
0402824310021	3440 HENNEPIN AVE	R2B	R3			
0402824310022	3444 HENNEPIN AVE	R2B	R3			
0402824310023	3448 HENNEPIN AVE	R2B	R3			
0402824310037	1425 35TH ST W	R2B	R3			
0402824310038	1429 35TH ST W	R2B	R3			
0402824310039	1433 35TH ST W	R2B	R3			
0402824310045	3514 HENNEPIN AVE	R4	R3			
0402824240119	3316 HENNEPIN AVE	R2B	R3			
0402824240120	3320 HENNEPIN AVE	R2B	R3			
0402824240121	3324 HENNEPIN AVE	R2B	R3			
0402824240175	3332 HENNEPIN AVE	R2B	OR1			
0402824420001	3525 HENNEPIN AVE	OR1	R3			
0402824420007	3523 HENNEPIN AVE	OR1	R3			

Property ID #	Address	Existing Primary Zoning	New Primary Zoning	TP Overlay (Add, Remove, or Keep Existing)	PO Overlay (Add, Remove, or Keep Existing)	IL Overlay (Add, Remove, or Keep Existing)
0402824310154	1430 36TH ST W	R5	R3			
0402824420030	3453 HENNEPIN AVE	R2B	R3			
0402824420031	3449 HENNEPIN AVE	R2B	R3			
0402824420032	3445 HENNEPIN AVE	R2B	R3			
0402824420033	3443 HENNEPIN AVE	R2B	R3			
0402824420034	3439 HENNEPIN AVE	R2B	R3			
0402824420035	3435 HENNEPIN AVE	R2B	R3			
0402824420036	3429 HENNEPIN AVE	R2B	R3			
0402824420037	3425 HENNEPIN AVE	R2B	R3			
0402824420039	3417 HENNEPIN AVE	R5	R3			
0402824420042	3405 HENNEPIN AVE	R5	R3			
0402824420044	3401 HENNEPIN AVE	R5	R3			
0402824420062	1412 36TH ST W	R4	R3			
0402824319002	3524 HENNEPIN AVE	R4	R3			
0402824249002	3240 HENNEPIN AVE	R2B	OR1			
0402824420207	3411 HENNEPIN AVE	R5	R3			
0402824420210	14121/2 36TH ST W	R4	R3			
0402824429003	3529 HENNEPIN AVE	R4	R3			
0402824429005	3421 HENNEPIN AVE	R5	R3			
0502824210034	3054 EXCELSIOR BLVD	C2	C3S		Keep Existing	
0502824210037	3100 EXCELSIOR BLVD	C2	C3S		Keep Existing	
0502824210038	3120 EXCELSIOR BLVD	C2	C3S		Keep Existing	
0502824210226	3012 EXCELSIOR BLVD	C2	C3A			
0502824210227	3025 LAKE ST W	C2	C3A			
0502824220003	3113 FRANCE AVE S	R4	R6			
0502824220006	3016 CHOWEN AVE S	MULTI	R1A			
0502824229004	3005 LAKE SHORE DR	R5	R6			
0502824229005	3030 LAKE SHORE DR	R5	R6			
0502824219004	3400 LIST PL	R4	R6			
0502824210241	3404 LIST PL	R4	R6			
0502824220128	3655 31ST ST W	MULTI	R1A			
0502824229007	3800 32ND ST W	R4	R6			
2702924330046	610 FRANKLIN AVE W	OR3	OR2			
2702924330079	1923 LYNDALE AVE S	OR3	OR2			
2802924440005	1936 LYNDALE AVE S	I1	C2			
3102923310111	36011/2 27TH ST E	I1	R1A			
3102923310112	3703 27TH ST E	MULTI	R1A			
3102923310113	3701 27TH ST E	I1	R1A			
3102923310117	3415 27TH ST E	I1	I1			Add
3102923310118	3525 27TH ST E	R4	R1A			
3102923310122	2705 36TH AVE S	I1	R1A			
3102923320005	26561/2 32ND AVE S	I2	I2			Add
3102923320007	3301 26TH ST E	I1	I1			Add
3102923320013	3119 26TH ST E	I2	I2			Add
3102923320014	2636 32ND AVE S	I2	I2			Add
3102923320015	2637 31ST AVE S	I2	I2			Add
3102923320016	2631 31ST AVE S	I2	I2			Add
3102923320017	3105 26TH ST E	I2	I2			Add
3102923320022	3309 26TH ST E	I1	I1			Add
3102923310045	2648 37TH AVE S	I1	R1A			
3102923310095	2653 34TH AVE S	I1	R1A			
3102923310107	3401 27TH ST E	I1	I1			Add
3102923310109	3501 27TH ST E	R4	R1A			
3102923310110	2701 36TH AVE S	I1	R1A			

Property ID #	Address	Existing Primary Zoning	New Primary Zoning	TP Overlay (Add, Remove, or Keep Existing)	PO Overlay (Add, Remove, or Keep Existing)	IL Overlay (Add, Remove, or Keep Existing)
3102923310001	3500 28TH ST E	I1	R4			
3102923320031	3301 27TH ST E	I1	I1			Add
3102923320032	2648 34TH AVE S	I1	I1			Add
3102923320035	2657 32ND AVE S	MULTI	I2			Add
3102923310123	2707 31ST AVE S	MULTI	R1A			
3102923320002	2715 31ST AVE S	MULTI	R1A			
3102923310124	2709 31ST AVE S	MULTI	R1A			
3202924340413	3339 ST LOUIS AVE	R1	R5			
3202924340414	3341 ST LOUIS AVE	R1	R5			
3202924340415	3343 ST LOUIS AVE	R1	R5			
3202924340416	3345 ST LOUIS AVE	R1	R5			
3202924340417	3347 ST LOUIS AVE	R1	R5			
3202924340418	3301 ST LOUIS AVE	R1	R5			
3202924340429	3349 ST LOUIS AVE	R1	R5			
3202924340430	3351 ST LOUIS AVE	R1	R5			
3202924340431	3353 ST LOUIS AVE	R1	R5			
3202924340432	3355 ST LOUIS AVE	R1	R5			
3202924340433	3357 ST LOUIS AVE	R1	R5			
3202924340434	3359 ST LOUIS AVE	R1	R5			
3202924340435	3361 ST LOUIS AVE	R1	R5			
3202924340436	3363 ST LOUIS AVE	R1	R5			
3202924340437	3365 ST LOUIS AVE	R1	R5			
3202924340438	3401 ST LOUIS AVE	R1	R5			
3202924340439	3403 ST LOUIS AVE	R1	R5			
3202924340440	3405 ST LOUIS AVE	R1	R5			
3202924340441	3407 ST LOUIS AVE	R1	R5			
3202924340442	3409 ST LOUIS AVE	R1	R5			
3202924340443	3411 ST LOUIS AVE	R1	R5			
3202924340444	3413 ST LOUIS AVE	R1	R5			
3202924340445	3415 ST LOUIS AVE	R1	R5			
3202924340446	3417 ST LOUIS AVE	R1	R5			
3202924340447	3367 ST LOUIS AVE	R1	R5			
3202924340449	3425 ST LOUIS AVE	R1	R5			
3202924340450	3423 ST LOUIS AVE	R1	R5			
3202924340451	3421 ST LOUIS AVE	R1	R5			
3202924340452	3419 ST LOUIS AVE	R1	R5			
3202924340453	3435 ST LOUIS AVE	R1	R5			
3202924340043	3118 LAKE ST W	C2	C3A			
3202924349000	3145 DEAN CT	MULTI	R6			
3202924340078	3129 28TH ST W	MULTI	R1A			
3202924340397	3113 28TH ST W	R5	R1A			
3202924340401	3315 ST PAUL AVE	R1	R5			
3202924340402	3317 ST PAUL AVE	R1	R5			
3202924340403	3319 ST PAUL AVE	R1	R5			
3202924340404	3321 ST PAUL AVE	R1	R5			
3202924340405	3323 ST PAUL AVE	R1	R5			
3202924340406	3325 ST PAUL AVE	R1	R5			
3202924340407	3327 ST PAUL AVE	R1	R5			
3202924340408	3329 ST PAUL AVE	R1	R5			
3202924340409	3331 ST LOUIS AVE	R1	R5			
3202924340410	3333 ST LOUIS AVE	R1	R5			
3202924340411	3335 ST LOUIS AVE	R1	R5			
3202924340412	3337 ST LOUIS AVE	R1	R5			
3202924330144	2917 CHOWEN AVE S	R1	R3			

Property ID #	Address	Existing Primary Zoning	New Primary Zoning	TP Overlay (Add, Remove, or Keep Existing)	PO Overlay (Add, Remove, or Keep Existing)	IL Overlay (Add, Remove, or Keep Existing)
3202924310075	3307 ST PAUL AVE	R1	R5			
3202924310076	3309 ST PAUL AVE	R1	R5			
3202924310077	3311 ST PAUL AVE	R1	R5			
3202924310078	3313 ST PAUL AVE	R1	R5			
3202924330091	2925 DREW AVE S	R2B	R3			
3202924330092	2929 DREW AVE S	R2B	R3			
3202924330093	2933 DREW AVE S	R2B	R3			
3202924330145	2915 CHOWEN AVE S	R1	R3			
3302924149001	2500 LYNDAL AVE S	OR1	OR2			
3302924149003	2406 LYNDAL AVE S	R6	OR2			
3302924430141	2813 HENNEPIN AVE	C1	C3A			
3302924449001	2815 DUPONT AVE S	R6	R3			
3302924440141	2822 LYNDAL AVE S	MULTI	C3A	Remove	Add	
3302924440146	2920 LYNDAL AVE S	C2	C3A		Add	
3302924440147	714 LAKE ST W	C3A	C3A		Add	
3302924340040	2900 HUMBOLDT AVE S	OR1	R6			
3302924340041	2908 HUMBOLDT AVE S	OR1	R6			
3302924340137	2808 HENNEPIN AVE	OR2	C3A		Add	
3302924349003	2833 KENWOOD ISLE DR	MULTI	R3			
3302924349004	2868 KENWOOD ISLE DR	R2B	R3			
3302924349005	2836 KENWOOD ISLE DR	R2B	R3			
3202924330160	3504 ST LOUIS AVE	R1	R3			
3202924330161	3502 ST LOUIS AVE	R1	R3			
3202924330162	3500 ST LOUIS AVE	R1	R3			
3202924340002	2800 XERXES AVE S	R4	R3			
3202924340003	2806 XERXES AVE S	R5	R3			
3202924340004	2812 XERXES AVE S	R4	R3			
3202924340454	3433 ST LOUIS AVE	R1	R5			
3202924340455	3431 ST LOUIS AVE	R1	R5			
3202924340456	3429 ST LOUIS AVE	R1	R5			
3202924340457	3427 ST LOUIS AVE	R1	R5			
3202924340458	3443 ST LOUIS AVE	R1	R5			
3202924340459	3441 ST LOUIS AVE	R1	R5			
3202924340460	3439 ST LOUIS AVE	R1	R5			
3202924340461	3437 ST LOUIS AVE	R1	R5			
3202924340462	3453 ST LOUIS AVE	R1	R5			
3202924340463	3451 ST LOUIS AVE	R1	R5			
3202924340464	3449 ST LOUIS AVE	R1	R5			
3202924340465	3447 ST LOUIS AVE	R1	R5			
3202924340466	3445 ST LOUIS AVE	R1	R5			
3202924340507	3457 ST LOUIS AVE	R1	R5			
3202924340508	3426 LAKE ST W	MULTI	R1A			
3202924430021	2817 XERXES AVE S	R5	R3			
3202924430022	2811 XERXES AVE S	R5	R3			
3202924430023	2805 XERXES AVE S	R2B	R3			
3202924430024	2801 XERXES AVE S	R4	R3			
3202924440010	2622 LAKE ST W	OR2	R5			
3202924430017	27011/2 28TH ST W	R1	R1A			
3302924349006	1425 28TH ST W	MULTI	OR2			
3302924440139	2919 ALDRICH AVE S	C2	C3A		Add	
3302924430137	2986 FREMONT AVE S	C2	C3A		Keep Existing	
3302924110134	2308 LYNDAL AVE S	R6	OR2			
3302924110147	2312 LYNDAL AVE S	R6	OR2			
3302924119002	2300 LYNDAL AVE S	R6	OR2			

Property ID #	Address	Existing Primary Zoning	New Primary Zoning	TP Overlay (Add, Remove, or Keep Existing)	PO Overlay (Add, Remove, or Keep Existing)	IL Overlay (Add, Remove, or Keep Existing)
3302924140025	2400 LYNDAL AVE S	R6	OR2			
3302924140026	2404 LYNDAL AVE S	R6	OR2			
3302924140029	2416 LYNDAL AVE S	OR1	OR2			
3302924140030	2420 LYNDAL AVE S	OR1	OR2			
3302924140031	2424 LYNDAL AVE S	OR1	OR2			
3302924140108	2428 LYNDAL AVE S	OR1	OR2			
3302924140109	2432 LYNDAL AVE S	OR1	OR2			
3302924140110	2436 LYNDAL AVE S	OR1	OR2			
3302924140111	2440 LYNDAL AVE S	OR1	OR2			
3302924140112	2444 LYNDAL AVE S	OR1	OR2			
3302924140113	2448 LYNDAL AVE S	OR1	OR2			
3402924330069	2926 HARRIET AVE	R2B	R5			
3402924330070	2928 HARRIET AVE	R2B	R5			
3402924330071	2929 GARFIELD AVE	I1	R5			
3402924330072	2925 GARFIELD AVE	I1	R5			
3402924330077	2901 GARFIELD AVE	I1	R1A			
3402924330078	2901 1/2 GARFIELD AVE	I1	R5			
3402924330079	2902 GARFIELD AVE	I1	C3A		Add	
3402924330081	2904 GARFIELD AVE	I1	C3A		Add	
3402924330082	2908 GARFIELD AVE	I1	C3A		Add	
3302924340042	2904 HUMBOLDT AVE S	OR1	R6			
3302924340055	2910 HOLMES AVE	C3S	C3S		Add	
3302924330015	1708 LAKE ST W	R6	C1			
3302924330016	1714 LAKE ST W	R6	C1			
3302924430003	1101 28TH ST W	R6	R3			
3302924430007	1113 28TH ST W	R6	R3			
3302924430009	1209 28TH ST W	I2	R3			
3302924430014	1309 28TH ST W	R6	R5			
3302924430015	2800 FREMONT AVE S	R6	R5			
3302924430016	2804 FREMONT AVE S	R6	R5			
3302924430017	2808 FREMONT AVE S	R6	R5			
3302924430018	2812 FREMONT AVE S	R6	R5			
3302924430021	2821 GIRARD AVE S	R6	R5			
3302924430022	2817 GIRARD AVE S	R6	R5			
3302924430023	2815 GIRARD AVE S	R6	R5			
3302924430024	2809 GIRARD AVE S	R6	R5			
3302924430025	2801 GIRARD AVE S	R6	R5			
3302924430032	2809 HENNEPIN AVE	C1	C3A			
3302924430033	2801 HENNEPIN AVE	C1	C3A			
3302924430039	2833 HENNEPIN AVE	C1	C3A		Add	
3302924430040	2829 HENNEPIN AVE	C1	C3A		Add	
3302924430041	2825 HENNEPIN AVE	C1	C3A		Add	
3302924430053	2828 DUPONT AVE S	I2	R5			
3302924430057	2916 EMERSON AVE S	C2	C3A		Keep Existing	
3302924430060	2917 FREMONT AVE S	I1	C3A		Keep Existing	
3302924430097	2928 FREMONT AVE S	C2	C3A		Keep Existing	
3302924430098	1300 1/2 LAKE ST W	C2	C3A		Keep Existing	
3302924430099	1300 LAKE ST W	C2	C3A		Keep Existing	
3302924430106	1200 LAKE ST W	C2	C3A		Keep Existing	
3302924430107	1208 LAKE ST W	C2	C3A		Keep Existing	
3302924430114	2809 FREMONT AVE S	R6	R3			
3302924430115	2825 FREMONT AVE S	R6	R5			
3302924430116	1300 LAGOON AVE	C2	C3A		Keep Existing	
3302924430120	2812 EMERSON AVE S	I2	R3			

Property ID #	Address	Existing Primary Zoning	New Primary Zoning	TP Overlay (Add, Remove, or Keep Existing)	PO Overlay (Add, Remove, or Keep Existing)	IL Overlay (Add, Remove, or Keep Existing)
3302924430121	2905 FREMONT AVE S	I1	C3A		Keep Existing	
3302924430122	2828 EMERSON AVE S	I2	R5			
3302924430124	2819 HENNEPIN AVE	C1	C3A		Add	
3302924430125	1116 LAKE ST W	C2	C3A		Keep Existing	
3302924430130	2812 DUPONT AVE S	R6	R5			
3302924430131	2820 DUPONT AVE S	I2	R5			
3302924430134	1210 LAGOON AVE	C2	C3A		Keep Existing	
3302924440002	2900 LYNDAL AVE S	C3A	C3A		Add	
3302924340112	1450 LAKE ST W	C3S	C3S		Add	
3302924340132	2880 HENNEPIN AVE	OR2	C3A		Keep Existing	
3302924340136	2806 HENNEPIN AVE	OR2	C3A		Add	
3302924440005	2916 LYNDAL AVE S	C2	C3A		Add	
3302924440006	2916 LYNDAL AVE S	C2	C3A		Add	
3402924340050	2816 PILLSBURY AVE	R5	R3			
3402924340051	2820 PILLSBURY AVE	R2B	R5			
3402924340052	2824 PILLSBURY AVE	R2B	R5			
3402924340053	214 29TH ST W	R2B	R5			
3402924340054	210 29TH ST W	R2B	R5			
3402924340055	2830 PILLSBURY AVE	R2B	R5			
3402924340056	216 29TH ST W	R2B	R5			
3502924330081	2923 OAKLAND AVE	OR1	R4			
3502924330082	2927 OAKLAND AVE	R2B	R4			
3502924430069	2817 14TH AVE S	R2B	R3			
3502924430070	2819 14TH AVE S	R2B	R3			
3402924330093	2917 LYNDAL AVE S	C2	C3A		Add	
3402924330094	2913 LYNDAL AVE S	C2	C3A		Add	
3402924330098	2901 LYNDAL AVE S	C2	C3A		Add	
3402924330100	2932 GARFIELD AVE	C2	C3A		Add	
3402924330101	2936 GARFIELD AVE	C2	C3A		Add	
3402924330102	2940 GARFIELD AVE	C2	C3A		Add	
3402924330103	2944 GARFIELD AVE	C2	C3A		Add	
3502924340002	2851 10TH AVE S	MULTI	R1A			
3502924340005	2853 10TH AVE S	I1	R1A			
3502924340006	2853 11TH AVE S	MULTI	R1A			
3302924440010	2928 LYNDAL AVE S	C2	C3A		Keep Existing	
3302924440011	2934 LYNDAL AVE S	C2	C3A		Keep Existing	
3302924440012	2936 LYNDAL AVE S	C2	C3A		Keep Existing	
3302924440013	2940 LYNDAL AVE S	C2	C3A		Keep Existing	
3302924440014	710 LAKE ST W	C2	C3A		Keep Existing	
3302924440015	2944 LYNDAL AVE S	C2	C3A		Keep Existing	
3302924440016	2800 LYNDAL AVE S	C4	C3A		Add	
3302924440020	2813 ALDRICH AVE S	R6	R5	Keep Existing	Add	
3302924440021	711 28TH ST W	R5	R5		Add	
3302924440022	717 28TH ST W	R5	R5		Add	
3302924440037	2800 BRYANT AVE S	R5	R3			
3302924440038	911 28TH ST W	R5	R3			
3302924440039	2810 BRYANT AVE S	R5	R3			
3302924440040	2812 BRYANT AVE S	R5	R3			
3302924440041	2816 BRYANT AVE S	R5	R3			
3302924440042	2820 BRYANT AVE S	R5	R3			
3302924440043	2821 COLFAX AVE S	R5	R3			
3302924440044	2817 COLFAX AVE S	R5	R3			
3302924440045	2813 COLFAX AVE S	R5	R3			
3302924440046	919 28TH ST W	R5	R3			

Property ID #	Address	Existing Primary Zoning	New Primary Zoning	TP Overlay (Add, Remove, or Keep Existing)	PO Overlay (Add, Remove, or Keep Existing)	IL Overlay (Add, Remove, or Keep Existing)
3302924440047	917 28TH ST W	R5	R3			
3302924440048	2809 COLFAX AVE S	R5	R3			
3302924440049	915 28TH ST W	R5	R3			
3302924440050	2800 COLFAX AVE S	R6	R3			
3302924440051	2808 COLFAX AVE S	R6	R3			
3302924440052	2814 COLFAX AVE S	R6	R3			
3302924440053	2816 COLFAX AVE S	R6	R3			
3302924440056	2817 DUPONT AVE S	R6	R3			
3302924440058	2809 DUPONT AVE S	R6	R3			
3302924440059	1015 28TH ST W	R6	R3			
3302924440060	1017 28TH ST W	R6	R3			
3302924440078	2836 LYNDALE AVE S	MULTI	C3A	Remove	Add	
3302924440079	2831 ALDRICH AVE S	R6	R6	Keep Existing	Add	
3302924440082	2917 ALDRICH AVE S	C2	C3A		Add	
3302924440083	2915 ALDRICH AVE S	C2	C3A		Add	
3302924440084	29011/2 ALDRICH AVE S	C3A	C3A		Add	
3302924440090	2919 COLFAX AVE S	R6	OR2			
3302924440091	2920 BRYANT AVE S	C4	C2		Add	
3302924440092	1006 LAKE ST W	OR2	C2		Add	
3302924440094	2924 BRYANT AVE S	C2	C2		Add	
3302924440095	2928 BRYANT AVE S	C2	C2		Add	
3302924440096	2932 BRYANT AVE S	C2	C2		Add	
3302924440108	2935 BRYANT AVE S	C2	C2		Add	
3302924440109	2929 BRYANT AVE S	C2	C2		Add	
3302924440121	2922 LYNDALE AVE S	C2	C3A		Keep Existing	
3302924440126	2835 ALDRICH AVE S	R6	R6	Keep Existing	Add	
3302924440128	2917 BRYANT AVE S	C4	C2		Add	
3302924440130	2908 LYNDALE AVE S	C3A	C3A		Add	
3302924440137	2828 LYNDALE AVE S	C2	C3A		Add	
3402924230062	2539 LYNDALE AVE S	R6	OR2			
3402924230063	2533 LYNDALE AVE S	R6	OR2			
3402924230067	2519 LYNDALE AVE S	R6	OR2			
3402924230068	2515 LYNDALE AVE S	R6	OR2			
3402924230069	2511 LYNDALE AVE S	R6	OR2			
3402924230070	2507 LYNDALE AVE S	R6	OR2			
3402924330090	2929 LYNDALE AVE S	C2	C3A		Add	
3402924330091	2925 LYNDALE AVE S	C2	C3A		Add	
3402924330092	2921 LYNDALE AVE S	C2	C3A		Add	
3402924340046	2800 PILLSBURY AVE	R5	R3			
3402924349001	211 28TH ST W	R5	R3			
3402924340048	2804 PILLSBURY AVE	R5	R3			
3402924340049	2808 PILLSBURY AVE	R5	R3			
3502924330085	2922 PARK AVE	R2B	R4			
3502924330086	2924 PARK AVE	R2B	R4			
3502924430057	2820 BLOOMINGTON AVE	R2B	R5			
3502924430058	1413 28TH ST E	R2B	R3			
3502924430061	2806 15TH AVE S	R2B	R3			
3502924430064	2812 15TH AVE S	R2B	R3			
3502924430067	2822 15TH AVE S	R2B	R3			
3402924430005	2848 4TH AVE S	I1	R1A			
3402924439000		I1	R1A			
3402924430007	2900 3RD AVE S	R2B	OR2			
3402924430008	2904 3RD AVE S	R2B	OR2			
3402924430009	2908 3RD AVE S	R2B	OR2			

Property ID #	Address	Existing Primary Zoning	New Primary Zoning	TP Overlay (Add, Remove, or Keep Existing)	PO Overlay (Add, Remove, or Keep Existing)	IL Overlay (Add, Remove, or Keep Existing)
3402924330151	2806 HARRIET AVE	R2B	R3			
3402924330080	2900 GARFIELD AVE	I1	R1A			
3402924330099	2851 LYNDAL AVE S	C2	R1A			
3402924330065	2900 HARRIET AVE	I1	R1A			
3402924340288	2828 BLAISDELL AVE	R2B	R5			
3402924340289	106 29TH ST W	R2B	R5			
3402924340290	114 29TH ST W	R2B	R5			
3402924430001	2851 2ND AVE S	I1	R1A			
3402924230170	2457 LYNDAL AVE S	OR1	OR2			
3402924230171	2453 LYNDAL AVE S	OR1	OR2			
3402924230172	2449 LYNDAL AVE S	OR1	OR2			
3402924230173	2445 LYNDAL AVE S	OR1	OR2			
3402924230174	2441 LYNDAL AVE S	OR1	OR2			
3402924230175	2437 LYNDAL AVE S	OR1	OR2			
3402924230176	2433 LYNDAL AVE S	OR1	OR2			
3402924230177	2429 1/2 LYNDAL AVE S	OR1	OR2			
3402924230178	2425 LYNDAL AVE S	OR1	OR2			
3402924230179	2421 LYNDAL AVE S	OR1	OR2			
3402924230180	2417 LYNDAL AVE S	OR1	OR2			
3402924340086	2905 PILLSBURY AVE	R2B	R5			
3402924340087	125 29TH ST W	R2B	R5			
3402924340088	121 29TH ST W	R2B	R5			
3402924340089	119 29TH ST W	R2B	R5			
3402924340093	13 29TH ST W	I1	R6			
3402924340095	2908 NICOLLET AVE	I1	R1A			
3402924340096	2901 BLAISDELL AVE	I1	R6			
3402924340097	17 29TH ST W	I1	R6			
3402924340118	218 29TH ST W	R2B	R5			
3402924340120	2825 PLEASANT AVE	R2B	R5			
3402924340121	2827 PLEASANT AVE	R2B	R5			
3402924340250	1 28TH ST W	I1	C3A		Keep Existing	
3402924340251	11 28TH ST W	I1	C3A		Keep Existing	
3402924340252	2900 PILLSBURY AVE	R2B	R5			
3402924340259	2901 PLEASANT AVE	R2B	R5			
3402924340261	2900 NICOLLET AVE	I1	C3A		Keep Existing	
3402924340263	2940 PILLSBURY AVE	I1	R5			
3402924340275	118 29TH ST W	R2B	R5			
3402924230220	2523 LYNDAL AVE S	R6	OR2			
3402924230219	2531 LYNDAL AVE S	R6	OR2			
3402924320140	2645 LYNDAL AVE S	R6	OR2			
3402924320141	2641 LYNDAL AVE S	R6	OR2			
3402924320142	2637 LYNDAL AVE S	R6	OR2			
3402924320143	2629 LYNDAL AVE S	OR1	OR2			
3402924320144	2625 LYNDAL AVE S	OR1	OR2			
3402924320145	2621 LYNDAL AVE S	OR1	OR2			
3402924330013	309 28TH ST W	R5	R3			
3402924330014	2804 PLEASANT AVE	R5	R3			
3402924330015	2810 PLEASANT AVE	R5	R3			
3402924330016	2820 PLEASANT AVE	R5	R3			
3402924330021	2817 GRAND AVE	R5	R3			
3402924330022	2813 GRAND AVE	R5	R3			
3402924330023	2809 GRAND AVE	R5	R3			
3402924330024	2805 GRAND AVE	R5	R3			
3402924330025	2801 GRAND AVE	R5	R3			

Property ID #	Address	Existing Primary Zoning	New Primary Zoning	TP Overlay (Add, Remove, or Keep Existing)	PO Overlay (Add, Remove, or Keep Existing)	IL Overlay (Add, Remove, or Keep Existing)
3402924330026	2800 GRAND AVE	R5	R3			
3402924330028	2817 HARRIET AVE	R2B	R3			
3402924330029	2815 HARRIET AVE	R2B	R3			
3402924330030	2809 HARRIET AVE	R2B	R3			
3402924330031	2805 HARRIET AVE	R2B	R3			
3402924330032	2801 HARRIET AVE	R2B	R3			
3402924330037	2912 PLEASANT AVE	I2	R5			
3402924330038	2916 PLEASANT AVE	I2	R5			
3402924330039	2922 PLEASANT AVE	I2	R5			
3402924330047	2900 GRAND AVE	R2B	R5			
3402924330048	2904 GRAND AVE	R2B	R5			
3402924330049	2910 GRAND AVE	R2B	R5			
3402924330050	2912 GRAND AVE	R2B	R5			
3402924330051	2916 GRAND AVE	R2B	R5			
3402924330052	2920 GRAND AVE	R2B	R5			
3402924330053	2924 GRAND AVE	R2B	R5			
3402924330054	2928 GRAND AVE	R2B	R5			
3402924330057	2925 HARRIET AVE	R2B	R5			
3402924330058	2921 HARRIET AVE	R2B	R5			
3402924330059	2913 HARRIET AVE	I1	R5			
3402924330060	2911 HARRIET AVE	I1	R5			
3402924330061	2907 HARRIET AVE	I1	R5			
3402924330062	2905 HARRIET AVE	I1	R5			
3402924330063	2903 HARRIET AVE	I1	R5			
3402924330064	2904 HARRIET AVE	I1	R5			
3402924330066	2904 HARRIET AVE	I1	R5			
3402924330067	2908 HARRIET AVE	I1	R5			
3402924330068	2912 HARRIET AVE	R2B	R5			
3402924330083	2908 GARFIELD AVE	I1	C3A		Add	
3402924330085	2916 GARFIELD AVE	C2	C3A		Add	
3402924330087	2920 GARFIELD AVE	C2	C3A		Add	
3402924330088	2924 GARFIELD AVE	C2	C3A		Add	
3402924330089	2928 GARFIELD AVE	C2	C3A		Add	
3502924430068	2823 14TH AVE S	R2B	R3			
3402924330105	2957 LYNDAL AVE S	C2	C3A		Keep Existing	
3402924330107	2953 LYNDAL AVE S	C2	C3A		Keep Existing	
3402924330111	2937 LYNDAL AVE S	C2	C3A		Add	
3402924330112	2933 LYNDAL AVE S	C2	C3A		Add	
3402924330113	2932 HARRIET AVE	R2B	R5			
3402924330114	2936 HARRIET AVE	C2	R5			
3402924330115	2940 HARRIET AVE	C2	R5			
3402924330116	2946 HARRIET AVE	C2	R5			
3402924330124	2945 GARFIELD AVE	MULTI	R5			
3402924330125	2937 GARFIELD AVE	I1	R5			
3402924330126	2933 GARFIELD AVE	I1	R5			
3402924330127	2932 GRAND AVE	R2B	R5			
3402924330128	2938 GRAND AVE	R2B	R5			
3402924330129	2940 GRAND AVE	R2B	R5			
3402924330130	2944 GRAND AVE	R2B	R5			
3402924330131	2948 GRAND AVE	R2B	R5			
3402924330137	2943 HARRIET AVE	R2B	R5			
3402924330138	2941 HARRIET AVE	R2B	R5			
3402924330139	2937 HARRIET AVE	R2B	R5			
3402924330140	2933 HARRIET AVE	R2B	R5			

Property ID #	Address	Existing Primary Zoning	New Primary Zoning	TP Overlay (Add, Remove, or Keep Existing)	PO Overlay (Add, Remove, or Keep Existing)	IL Overlay (Add, Remove, or Keep Existing)
3402924330141	2932 PLEASANT AVE	I2	R5			
3402924330148	2800 HARRIET AVE	R2B	R3			
3402924330149	509 28TH ST W	R2B	R3			
3402924330150	2804 HARRIET AVE	R2B	R3			
3402924330152	2808 HARRIET AVE	R2B	R3			
3402924330153	2812 HARRIET AVE	R2B	R3			
3402924330154	2816 HARRIET AVE	R2B	R3			
3402924330155	2818 HARRIET AVE	R2B	R3			
3402924330156	2824 HARRIET AVE	R2B	R3			
3402924330157	2825 GARFIELD AVE	R2B	R3			
3402924330158	2821 GARFIELD AVE	R2B	R3			
3402924330159	2817 GARFIELD AVE	R2B	R3			
3402924330160	2813 GARFIELD AVE	R2B	R3			
3402924330161	2809 GARFIELD AVE	R2B	R3			
3402924330162	2805 GARFIELD AVE	R2B	R3			
3402924330163	2801 GARFIELD AVE	R2B	R3			
3402924330164	515 28TH ST W	R2B	R3			
3402924330165	601 28TH ST W	R5	R5		Add	
3402924330166	609 28TH ST W	R5	R5		Add	
3402924330167	2812 GARFIELD AVE	R2B	R5		Add	
3402924330168	2816 GARFIELD AVE	R2B	R5		Add	
3402924330169	2820 GARFIELD AVE	R2B	R5		Add	
3402924330170	2824 GARFIELD AVE	R2B	R5		Add	
3402924330171	2827 LYNDAL AVE S	C2	C3A		Add	
3402924330172	2823 LYNDAL AVE S	C2	C3A		Add	
3402924330173	2817 LYNDAL AVE S	C2	C3A		Add	
3402924330174	2815 LYNDAL AVE S	C2	C3A		Add	
3402924330175	2809 LYNDAL AVE S	C2	C3A		Add	
3402924330176	2801 LYNDAL AVE S	C2	C3A		Add	
3402924330177	2900 PLEASANT AVE	I2	R5			
3402924330178	312 LAKE ST W	MULTI	R5			
3402924330184	2909 GARFIELD AVE	I1	R5			
3402924330186	2928 PLEASANT AVE	I2	R5			
3402924330187	2946 PLEASANT AVE	I2	R5			
3402924330192	2903 LYNDAL AVE S	C2	C3A		Add	
3402924330193	2825 HARRIET AVE	R2B	R5			
3402924330194	2845 HARRIET AVE	I1	R5			
3402924340024	2815 BLAISDELL AVE	I1	C3A		Keep Existing	
3402924340036	2829 PILLSBURY AVE	R2B	R5			
3402924340039	2825 PILLSBURY AVE	R2B	R5			
3402924340060	2821 PLEASANT AVE	R2B	R5			
3402924340061	2817 PLEASANT AVE	R2B	R3			
3402924340062	2815 PLEASANT AVE	R2B	R3			
3402924340063	2809 PLEASANT AVE	R5	R3			
3402924349003	223 28TH ST W	R5	R3			
3402924340065	2801 PLEASANT AVE	R5	R3			
3402924340068	211 29TH ST W	R2B	R5			
3402924340070	2906 PILLSBURY AVE	R2B	R5			
3402924340071	2908 PILLSBURY AVE	R2B	R1A			
3402924340077	217 29TH ST W	R2B	R5			
3402924340081	101 29TH ST W	R2B	R5			
3402924340085	2908 BLAISDELL AVE	R2B	R1A			
3402924430002	2851 STEVENS AVE	I1	R1A			
3402924330195	2945 LYNDAL AVE S	C2	C3A		Keep Existing	

Property ID #	Address	Existing Primary Zoning	New Primary Zoning	TP Overlay (Add, Remove, or Keep Existing)	PO Overlay (Add, Remove, or Keep Existing)	IL Overlay (Add, Remove, or Keep Existing)
3402924330196	2956 GARFIELD AVE	C2	C3A		Keep Existing	
3402924330197	600 LAKE ST W	C2	C3A		Keep Existing	
3402924340291	111 29TH ST W	R2B	R5			
3402924340292	109 28TH ST W	C1	R5			
3402924340293	224 LAKE ST W	MULTI	C4			
3402924340295	2933 PLEASANT AVE	I2	R5			
3402924430010	2912 3RD AVE S	R4	OR2			
3402924430011	2916 3RD AVE S	R2B	OR2			
3402924430012	2922 3RD AVE S	R2B	OR2			
3402924430014	2932 3RD AVE S	R2B	OR2			
3402924430016	2937 2ND AVE S	R2B	OR2			
3402924430017	2933 2ND AVE S	R2B	OR2			
3402924430018	2929 2ND AVE S	R2B	OR2			
3402924430019	2925 2ND AVE S	R2B	OR2			
3402924430020	2921 2ND AVE S	R2B	OR2			
3402924430021	2919 2ND AVE S	R2B	OR2			
3402924430022	2913 2ND AVE S	R2B	OR2			
3402924430023	2909 2ND AVE S	R2B	OR2			
3402924430024	2905 2ND AVE S	R2B	OR2			
3402924430025	2901 2ND AVE S	R2B	OR2			
3402924430072	2810 1ST AVE S	R5	R6			
3402924430074	2812 1ST AVE S	R5	R6			
3402924430077	2822 1ST AVE S	R5	R6			
3402924430078	2826 1ST AVE S	R5	R6			
3402924430079	2830 1ST AVE S	I1	R6			
3402924430080	2834 1ST AVE S	I1	R6			
3402924430083	2845 NICOLLET AVE	C2	C3A		Keep Existing	
3402924430084	2843 NICOLLET AVE	C2	C3A		Keep Existing	
3402924430085	2839 NICOLLET AVE	C2	C3A		Keep Existing	
3402924430086	2835 NICOLLET AVE	C2	C3A		Keep Existing	
3402924430087	2831 NICOLLET AVE	C2	C3A		Keep Existing	
3402924430088	2827 NICOLLET AVE	C2	C3A		Keep Existing	
3402924430091	2815 NICOLLET AVE	C2	C3A		Keep Existing	
3402924430123	2835 STEVENS AVE	I1	R5			
3402924430124	2829 STEVENS AVE	I1	R5			
3402924430125	2831 STEVENS AVE	I1	R5			
3402924430140	2800 1ST AVE S	C1	R6			
3402924430142	2827 STEVENS AVE	I1	R5			
3402924430144	2801 NICOLLET AVE	C2	C3A		Keep Existing	
3402924439001	2928 3RD AVE S	R5	OR2			
3402924430156	2838 1ST AVE S	I1	R6			
3402924430165	28192823 NICOLLET AVE	C2	C3A		Keep Existing	
3402924430167	2820 1ST AVE S	R5	R6			
3402924440012	2835 CLINTON AVE	I1	OR3			
3402924440013	2836 CLINTON AVE	I1	OR3			
3402924440014	300 29TH ST E	I1	R1A			
3402924440015	340 29TH ST E	I1	R1A			
3402924440016	2900 CLINTON AVE	I1	OR2			
3402924440017	2912 CLINTON AVE	R2B	OR2	Remove		
3402924440018	2914 CLINTON AVE	R2B	OR2			
3402924440019	2918 CLINTON AVE	R2B	OR2			
3402924440021	2921 3RD AVE S	R2B	OR2			
3402924440025	2905 3RD AVE S	R2B	OR2			
3402924440026	2901 3RD AVE S	R2B	OR2			

Property ID #	Address	Existing Primary Zoning	New Primary Zoning	TP Overlay (Add, Remove, or Keep Existing)	PO Overlay (Add, Remove, or Keep Existing)	IL Overlay (Add, Remove, or Keep Existing)
3402924440045	2926 CLINTON AVE	R2B	OR2			
3402924440047	2930 CLINTON AVE	I2	OR2			
3402924440048	2928 CLINTON AVE	R2B	OR2			
3402924440049	2932 CLINTON AVE	I2	OR2			
3402924440056	2937 3RD AVE S	I2	OR2			
3402924440057	2933 3RD AVE S	I2	OR2			
3402924440058	2929 3RD AVE S	R2B	OR2			
3402924440059	2925 3RD AVE S	R2B	OR2			
3402924440060	2900 PORTLAND AVE	R5	R4			
3402924440061	2906 PORTLAND AVE	R5	R4			
3402924440062	2908 PORTLAND AVE	R5	R4			
3402924440063	2914 PORTLAND AVE	R5	R4			
3402924440066	2922 PORTLAND AVE	R5	R4			
3402924440067	2928 PORTLAND AVE	R5	R4			
3402924440068	2932 PORTLAND AVE	R5	R4			
3402924440069	2936 PORTLAND AVE	R5	R4			
3402924440070	2940 PORTLAND AVE	R5	R4			
3402924440073	2941 5TH AVE S	R5	R4			
3402924440074	2937 5TH AVE S	R5	R4			
3402924440075	2933 5TH AVE S	R5	R4			
3402924440076	2929 5TH AVE S	R5	R4			
3402924440077	2925 5TH AVE S	R5	R4			
3402924440078	2921 5TH AVE S	R5	R4			
3402924440079	2917 5TH AVE S	R5	R4			
3402924440080	2915 5TH AVE S	R5	R4			
3402924440081	2909 5TH AVE S	I1	R4			
3402924440082	2905 5TH AVE S	I1	R4			
3402924440083	2901 5TH AVE S	I1	R4			
3402924440084	2900 5TH AVE S	I2	R4			
3402924440100	2800 PORTLAND AVE	R6	R5			
3402924440101	2804 PORTLAND AVE	R6	R5			
3402924440102	2810 PORTLAND AVE	R6	R5			
3402924440103	2814 PORTLAND AVE	R6	R5			
3402924440104	2816 PORTLAND AVE	R6	R5			
3402924440105	2820 PORTLAND AVE	R6	R5			
3402924440108	2817 5TH AVE S	R2B	R5			
3402924440109	2813 5TH AVE S	R2B	R5			
3402924440110	2809 5TH AVE S	R2B	R5			
3402924440111	2805 5TH AVE S	R2B	R5			
3402924440112	2801 5TH AVE S	R2B	R5			
3402924440125	2928 5TH AVE S	I1	R4			
3402924440126	2938 5TH AVE S	I1	R4			
3402924440128	400 LAKE ST E	I1	C4			Remove
3402924440129	2929 4TH AVE S	I1	R4			
3402924440130	2917 4TH AVE S	I1	R4			
3402924440133	2916 PORTLAND AVE	R5	R4			
3402924440141	2857 5TH AVE S	MULTI	R1A			
3402924440142	2841 5TH AVE S	MULTI	R5			
3402924440143	2843 4TH AVE S	I1	R1A			
3402924440144	2839 4TH AVE S	I1	OR3			
3402924440145	2828 PORTLAND AVE	R6	R5			
3402924440150	2829 5TH AVE S	I1	R5			
3402924440153	2920 CLINTON AVE	R2B	OR2			
3402924440154	2801 4TH AVE S	I1	OR3			

Property ID #	Address	Existing Primary Zoning	New Primary Zoning	TP Overlay (Add, Remove, or Keep Existing)	PO Overlay (Add, Remove, or Keep Existing)	IL Overlay (Add, Remove, or Keep Existing)
3402924440156	2919 3RD AVE S	R3	OR2			
3402924440158	2828 5TH AVE S	I1	OR3			
3402924440159	2832 5TH AVE S	I1	OR3			
3402924440160	2840 4TH AVE S	I1	OR3			
3402924440161	2844 4TH AVE S	I1	OR3			
3402924440162	2909 3RD AVE S	R2B	OR2			
3402924430173	2826 STEVENS AVE	R4	R5			
3502924330003	2845 PORTLAND AVE	I1	R1A			
3502924330005	627 28TH ST E	R2B	R5			
3502924330006	2805 OAKLAND AVE	R2B	R5			
3502924330007	2809 OAKLAND AVE	R2B	R5			
3502924330012	2817 OAKLAND AVE	R2B	R5			
3502924330015	2825 OAKLAND AVE	R2B	R5			
3502924330016	2829 OAKLAND AVE	R2B	R5			
3502924330019	2809 PARK AVE	R6	R5			
3502924330020	2829 PARK AVE	R6	R5			
3502924330021	2830 COLUMBUS AVE	R6	R5			
3502924330022	2844 COLUMBUS AVE	R6	R5			
3502924330023	2833 PARK AVE	R6	R5			
3502924330024	2835 PARK AVE	R6	R5			
3502924330025	2841 PARK AVE	R6	R5			
3502924330031	2845 COLUMBUS AVE	OR2	R1A			
3502924330035	2864 CHICAGO AVE	C1	C3A		Add	
3502924430228	1509 28TH ST E	R2B	R3			
3502924430230	2811 15TH AVE S	R2B	R3			
3502924430231	2801 14TH AVE S	R2B	R3			
3502924430232	2919 13TH AVE S	R2B	R3			
3502924439001	2802 BLOOMINGTON AVE	R4	R5			
3602924410081	2712 31ST AVE S	I2	R4			
3602924410082	2716 31ST AVE S	I2	R4			
3602924410085	2746 31ST AVE S	I2	R4			
3602924410086	2745 30TH AVE S	I1	R1A			
3602924410087	2741 30TH AVE S	I1	R1A			
3602924410088	2737 30TH AVE S	I1	R1A			
3602924410089	2733 30TH AVE S	I1	R1A			
3502924340042	2941 CHICAGO AVE	C2	C3A		Add	
3502924340126	800 LAKE ST E	C2	C3A		Add	
3502924340125	2855 CHICAGO AVE	C2	R1A			
3502924340128	2801 CHIGAGO AVE	C2	OR3			
3502924340129	2837 CHICAGO AVE	C2	OR3			
3502924340130	2800 10TH AVE S	I1	OR3			
3502924330038	2806 OAKLAND AVE	R2B	R5			
3502924330051	2816 COLUMBUS AVE	R6	R5			
3502924440206	1542 LAKE ST E	C1	C1		Add	
3502924440207	1552 LAKE ST E	C4	C4		Add	
3502924440211	2926 CEDAR AVE	R6	R5		Keep Existing	
3502924440212	2922 CEDAR AVE	R6	R5		Keep Existing	
3502924440213	2839 17TH AVE S	R2B	R1A			
3502924449000	2850 CEDAR AVE	R6	R5		Keep Existing	
3502924440216	2839 18TH AVE S	MULTI	R1A			
3502924440217	2900 17TH AVE S	R2B	R3			
3502924440219	2925 18TH AVE S	R2B	R3			
3502924430220	2817 15TH AVE S	R2B	R3			
3502924430221	2819 15TH AVE S	R2B	R3			

Property ID #	Address	Existing Primary Zoning	New Primary Zoning	TP Overlay (Add, Remove, or Keep Existing)	PO Overlay (Add, Remove, or Keep Existing)	IL Overlay (Add, Remove, or Keep Existing)
3502924430222	2918 14TH AVE S	R2B	R3			
3502924430018	2911 13TH AVE S	R2B	R3			
3502924430223	2913 13TH AVE S	R2B	R3			
3502924430224	2820 15TH AVE S	R2B	R3			
3502924430225	2832 15TH AVE S	R2B	R3			
3502924430226	2922 14TH AVE S	R2B	R3			
3502924430227	2926 14TH AVE S	R2B	R3			
3502924430117	2844 BLOOMINGTON AVE	R2B	R5			
3502924430116	2840 BLOOMINGTON AVE	R2B	R5			
3502924330001	2907 PORTLAND AVE	I1	R4			
3502924330052	2825 PARK AVE	R6	R5			
3502924330068	2833 OAKLAND AVE	R2B	R5			
3502924330069	2828 OAKLAND AVE	R2B	R5			
3502924330087	2927 PARK AVE	R2B	R4			
3502924330088	2933 PARK AVE	R2B	R4			
3502924330089	2935 PARK AVE	R2B	R4			
3502924330093	2926 COLUMBUS AVE	R2B	R6			
3502924330113	2818 OAKLAND AVE	R2B	R5			
3502924330114	2824 OAKLAND AVE	R2B	R5			
3502924330124	2918 CHICAGO AVE	MULTI	C3A		Add	
3502924330125	2920 CHICAGO AVE	C2	C3A		Add	
3502924330126	2923 COLUMBUS AVE	R2B	R4			
3502924330127	2919 COLUMBUS AVE	R2B	R4			
3502924330128	2915 COLUMBUS AVE	R2B	R4			
3502924330129	2911 COLUMBUS AVE	R2B	R4			
3502924330130	2907 COLUMBUS AVE	R2B	R4			
3502924330131	2905 COLUMBUS AVE	R2B	R4			
3502924330133	2900 COLUMBUS AVE	R2B	R4			
3502924330134	2904 COLUMBUS AVE	R2B	R4			
3502924330135	2906 COLUMBUS AVE	R2B	R4			
3502924330136	2910 COLUMBUS AVE	R2B	R4			
3502924330137	2914 COLUMBUS AVE	R2B	R4			
3502924330138	2918 COLUMBUS AVE	R2B	R4			
3502924330139	2924 COLUMBUS AVE	R2B	R4			
3502924330140	2925 PARK AVE	R2B	R4			
3502924330141	2921 PARK AVE	R2B	R4			
3502924330142	2915 PARK AVE	R2B	R4			
3502924330143	2911 PARK AVE	R2B	R4			
3502924330144	2907 PARK AVE	R2B	R4			
3502924330145	2903 PARK AVE	R2B	R4			
3502924330146	2930 PARK AVE	R2B	R4			
3502924330147	2932 PARK AVE	R2B	R4			
3502924330148	2938 PARK AVE	R2B	R4			
3502924330149	2942 PARK AVE	R2B	R4			
3502924330150	2946 PARK AVE	R2B	R4			
3502924330154	2945 OAKLAND AVE	R2B	R4			
3502924330155	2941 OAKLAND AVE	R2B	R4			
3502924330156	2937 OAKLAND AVE	R2B	R4			
3502924330157	2933 OAKLAND AVE	R2B	R4			
3502924330158	2929 OAKLAND AVE	R2B	R4			
3502924330171	2915 PORTLAND AVE	I1	R4			
3502924330172	736 LAKE ST E	C2	C3A		Add	
3502924330173	2840 OAKLAND AVE	MULTI	R5			
3502924330174	2841 PORTLAND AVE	I1	R5			

Property ID #	Address	Existing Primary Zoning	New Primary Zoning	TP Overlay (Add, Remove, or Keep Existing)	PO Overlay (Add, Remove, or Keep Existing)	IL Overlay (Add, Remove, or Keep Existing)
3502924330175	2841 OAKLAND AVE	I1	R5			
3502924330184	615 28TH ST E	R2B	R5			
3502924330185	2853 COLUMBUS AVE	C2	R4			
3502924330188	2843 COLUMBUS AVE	OR2	R1A			
3502924330191	2854 COLUMBUS AVE	OR1	R4			
3502924330193	2900 CHICAGO AVE	C1	C3A		Add	
3502924340007	2900 12TH AVE S	R2B	R3			
3502924340008	2904 12TH AVE S	R2B	R3			
3502924340009	2908 12TH AVE S	R2B	R3			
3502924340010	2912 12TH AVE S	R2B	R3			
3502924340011	2916 12TH AVE S	R2B	R3			
3502924340012	2920 12TH AVE S	R2B	R3			
3502924340013	2924 12TH AVE S	R2B	R3			
3502924340014	2926 12TH AVE S	R2B	R3			
3502924440185	2813 17TH AVE S	R2B	R3			
3502924440186	2807 17TH AVE S	R2B	R3			
3502924440187	2801 17TH AVE S	R2B	R3			
3502924440188	1711 28TH ST E	R2B	R3			
3502924440189	2824 18TH AVE S	R2B	R3			
3502924440190	2826 18TH AVE S	R2B	R3			
3502924440191	2832 18TH AVE S	R2B	R3			
3502924440192	2836 18TH AVE S	R2B	R3			
3502924440194	2837 17TH AVE S	R2B	R3			
3502924440195	2833 17TH AVE S	R2B	R3			
3502924440196	2829 17TH AVE S	R2B	R3			
3502924440197	2825 17TH AVE S	R2B	R3			
3502924440198	2826 CEDAR AVE	R6	R5			
3502924440199	2830 CEDAR AVE	R6	R5			
3502924440202	2837 18TH AVE S	R2B	R3			
3502924430122	2833 15TH AVE S	R2B	R3			
3502924430123	2827 15TH AVE S	R2B	R3			
3502924430129	2813 15TH AVE S	R2B	R3			
3502924430132	2823 15TH AVE S	R2B	R3			
3502924430133	2825 15TH AVE S	R2B	R3			
3602924410067	2730 30TH AVE S	I1	R2B			
3602924410068	2732 30TH AVE S	I1	R2B			
3602924410069	2736 30TH AVE S	I1	R2B			
3602924410070	2740 30TH AVE S	I1	R2B			
3602924410071	2744 30TH AVE S	I1	R2B			
3502924340015	2932 12TH AVE S	R2B	R3			
3502924340016	2936 12TH AVE S	R2B	R3			
3502924340017	2940 12TH AVE S	C2	R3			
3502924340024	2941 11TH AVE S	R2B	R5			
3502924340025	2939 11TH AVE S	R2B	R5			
3502924340026	2933 11TH AVE S	R2B	R5			
3502924340027	2929 11TH AVE S	R2B	R5			
3502924340028	2925 11TH AVE S	R2B	R5			
3502924340045	1113 28TH ST E	R2B	R3			
3502924340047	2806 12TH AVE S	R2B	R3			
3502924340048	2812 12TH AVE S	R2B	R3			
3502924340049	2816 12TH AVE S	R2B	R3			
3502924340050	2818 12TH AVE S	R2B	R3			
3502924340051	2820 12TH AVE S	R2B	R3			
3502924340052	2828 12TH AVE S	R2B	R3			

Property ID #	Address	Existing Primary Zoning	New Primary Zoning	TP Overlay (Add, Remove, or Keep Existing)	PO Overlay (Add, Remove, or Keep Existing)	IL Overlay (Add, Remove, or Keep Existing)
3502924340053	2830 12TH AVE S	R2B	R3			
3502924340054	2834 12TH AVE S	R2B	R3			
3502924340055	2836 12TH AVE S	R2B	R3			
3502924340058	2846 12TH AVE S	R2B	R3			
3502924340059	2847 11TH AVE S	I1	R3			
3502924340061	2843 11TH AVE S	I1	R3			
3502924340064	2837 11TH AVE S	R2B	R3			
3502924340065	2827 11TH AVE S	R2B	R3			
3502924340066	2823 11TH AVE S	R2B	R3			
3502924340067	2819 11TH AVE S	R2B	R3			
3502924340068	2817 11TH AVE S	R2B	R3			
3502924340069	2811 11TH AVE S	R2B	R3			
3502924340070	1101 28TH ST E	R2B	R3			
3502924340071	1105 28TH ST E	R2B	R3			
3502924340072	1109 28TH ST E	R2B	R3			
3502924340089	2819 10TH AVE S	R2B	R5			
3502924340090	2815 10TH AVE S	R2B	R5			
3502924340091	2811 10TH AVE S	R2B	R5			
3502924340092	1001 28TH ST E	R6	R5			
3502924340107	1019 28TH ST E	R2B	R5			
3502924340110	2851 CHICAGO AVE	C2	R1A			
3502924340113	2839 11TH AVE S	I1	R3			
3502924340114	2800 12TH AVE S	R2B	R3			
3502924440066	2928 17TH AVE S	R2B	R3			
3502924440067	2932 17TH AVE S	R2B	R3			
3502924440068	2936 17TH AVE S	R2B	R3			
3502924440071	2935 16TH AVE S	R2B	R3			
3502924440072	2931 16TH AVE S	R2B	R3			
3502924440073	2927 16TH AVE S	R2B	R3			
3502924440074	2928 18TH AVE S	R2B	R3			
3502924440075	2930 18TH AVE S	R2B	R3			
3502924440076	2934 18TH AVE S	R2B	R3			
3502924440077	2941 17TH AVE S	R2B	R3			
3502924440078	2937 17TH AVE S	R2B	R3			
3502924440079	2933 17TH AVE S	R2B	R3			
3502924440080	2938 18TH AVE S	R2B	R3			
3502924440082	2930 CEDAR AVE	R6	R5		Keep Existing	
3502924440083	2934 CEDAR AVE	R6	R5		Keep Existing	
3502924440089	2939 18TH AVE S	R2B	R3			
3502924440090	2935 18TH AVE S	R2B	R3			
3502924440091	2931 18TH AVE S	R2B	R3			
3502924440092	2800 17TH AVE S	R2B	R3			
3502924440093	2806 17TH AVE S	R2B	R3			
3502924440094	2808 17TH AVE S	R2B	R3			
3502924440095	2814 17TH AVE S	R2B	R3			
3502924440096	2816 17TH AVE S	R2B	R3			
3502924440097	2820 17TH AVE S	R2B	R3			
3502924440098	2824 17TH AVE S	R2B	R3			
3502924440099	1609 28TH ST E	R2B	R3			
3502924440100	2805 16TH AVE S	R2B	R3			
3502924440101	2809 16TH AVE S	R2B	R3			
3502924440102	2813 16TH AVE S	R2B	R3			
3502924440103	2815 16TH AVE S	R2B	R3			
3502924440104	2821 16TH AVE S	R2B	R3			

Property ID #	Address	Existing Primary Zoning	New Primary Zoning	TP Overlay (Add, Remove, or Keep Existing)	PO Overlay (Add, Remove, or Keep Existing)	IL Overlay (Add, Remove, or Keep Existing)
3502924440105	2825 16TH AVE S	R2B	R3			
3502924440106	2800 16TH AVE S	R2B	R3			
3502924440107	2804 16TH AVE S	R2B	R3			
3502924440108	2808 16TH AVE S	R2B	R3			
3502924440109	2812 16TH AVE S	R2B	R3			
3502924440110	2816 16TH AVE S	R2B	R3			
3502924440111	2820 16TH AVE S	R2B	R3			
3502924440112	2824 16TH AVE S	R2B	R3			
3502924440113	2803 BLOOMINGTON AVE	R2B	R5			
3502924430004	2853 15TH AVE S	R2B	R1A			
3502924430006	2912 14TH AVE S	R2B	R3			
3502924430007	2914 14TH AVE S	R2B	R3			
3502924430010	2920 14TH AVE S	R2B	R3			
3502924430014	2928 14TH AVE S	R2B	R3			
3502924430019	2909 13TH AVE S	R2B	R3			
3502924430023	2929 13TH AVE S	OR1	R3			
3502924430024	2927 13TH AVE S	R2B	R3			
3502924430025	2923 13TH AVE S	R2B	R3			
3502924430027	2903 13TH AVE S	R2B	R3			
3502924430029	2900 13TH AVE S	R2B	R3			
3502924430030	2908 13TH AVE S	R2B	R3			
3502924430031	2912 13TH AVE S	R2B	R3			
3502924430032	2916 13TH AVE S	R2B	R3			
3502924430033	2920 13TH AVE S	R2B	R3			
3502924430034	2924 13TH AVE S	OR1	R3			
3502924440038	2921 16TH AVE S	R2B	R3			
3502924440039	2917 16TH AVE S	R2B	R3			
3502924440040	2913 16TH AVE S	R2B	R3			
3502924440041	2909 16TH AVE S	R2B	R3			
3502924440042	2905 16TH AVE S	R2B	R3			
3502924440043	2901 16TH AVE S	R2B	R3			
3502924430229	2801 15TH AVE S	R2B	R3			
3602924320078	2700 HIAWATHA AVE	I2	R1A			
3602924420028	2708 29TH AVE S	I2	I2			Add
3602924420032	2601 27TH AVE S	I2	I2			Add
3502924430044	2929 12TH AVE S	C2	R3			
3502924430045	2925 12TH AVE S	R2B	R3			
3502924430046	2921 12TH AVE S	R2B	R3			
3502924430047	2917 12TH AVE S	R2B	R3			
3502924430048	2913 12TH AVE S	R2B	R3			
3502924430049	2907 12TH AVE S	R2B	R3			
3502924430050	2903 12TH AVE S	R2B	R3			
3502924430051	2901 12TH AVE S	R2B	R3			
3502924430056	2816 BLOOMINGTON AVE	R2B	R5			
3502924430071	2813 14TH AVE S	R2B	R3			
3502924430072	2815 14TH AVE S	R2B	R3			
3502924430074	1403 28TH ST E	R2B	R3			
3502924430075	1407 28TH ST E	R2B	R3			
3502924430076	1315 28TH ST E	R2B	R3			
3502924430077	2800 14TH AVE S	R2B	R3			
3502924430078	2806 14TH AVE S	R2B	R3			
3502924430079	2810 14TH AVE S	R2B	R3			
3502924430080	2814 14TH AVE S	R2B	R3			
3502924430081	2816 14TH AVE S	R2B	R3			

Property ID #	Address	Existing Primary Zoning	New Primary Zoning	TP Overlay (Add, Remove, or Keep Existing)	PO Overlay (Add, Remove, or Keep Existing)	IL Overlay (Add, Remove, or Keep Existing)
3502924430082	2820 14TH AVE S	R2B	R3			
3502924430083	2824 14TH AVE S	R2B	R3			
3502924430084	2821 13TH AVE S	I1	R3			
3502924430085	2825 13TH AVE S	I1	R3			
3502924430086	2817 13TH AVE S	I1	R3			
3502924430087	2815 13TH AVE S	I1	R3			
3502924440203	2831 18TH AVE S	R2B	R3			
3502924440204	2827 18TH AVE S	R2B	R3			
3502924430109	2833 14TH AVE S	R2B	R3			
3502924430111	2827 14TH AVE S	R2B	R3			
3502924430112	2826 BLOOMINGTON AVE	R2B	R5			
3502924430113	2830 BLOOMINGTON AVE	R2B	R5			
3502924430114	2834 BLOOMINGTON AVE	R2B	R5			
3502924430115	2836 BLOOMINGTON AVE	R2B	R5			
3502924430118	28351/2 BLOOMINGTON	R2B	R1A			
3502924430119	28331/2 BLOOMINGTON	R2B	R1A			
3502924430120	2841 15TH AVE S	R2B	R3			
3502924430121	2837 15TH AVE S	R2B	R3			
0402824210076	3041 HOLMES AVE	OR1	R5		Add	
0402824210077	3037 HOLMES AVE	OR1	R5		Add	
0402824210078	3033 HOLMES AVE	OR1	R5		Add	
0402824210079	3029 HOLMES AVE	OR1	R5		Add	
3502924430088	2813 13TH AVE S	R2B	R3			
3502924430089	2807 13TH AVE S	R2B	R3			
3502924430090	1301 28TH ST E	R2B	R3			
3502924430091	1303 28TH ST E	R2B	R3			
3502924430092	1309 28TH ST E	R2B	R3			
3502924430093	1200 29TH ST E	I1	R1A			
3502924430094	28391/2 13TH AVE S	I1	R1A			
3502924430095	2826 15TH AVE S	R2B	R3			
3502924430096	2828 15TH AVE S	R2B	R3			
3502924430099	2834 15TH AVE S	R2B	R3			
3502924430100	2840 15TH AVE S	R2B	R3			
3502924430101	28351/2 15TH AVE S	R2B	R1A			
3502924430102	28391/2 14TH AVE S	R2B	R1A			
3502924430103	28351/2 14TH AVE S	R2B	R1A			
3502924430105	2841 14TH AVE S	R2B	R3			
3502924430106	2839 14TH AVE S	R2B	R3			
3502924430107	2837 14TH AVE S	R2B	R3			
3502924440135	2904 CEDAR AVE	R6	R5		Keep Existing	
3502924440136	2908 CEDAR AVE	R6	R5		Keep Existing	
3502924440137	2916 CEDAR AVE	R6	R5		Keep Existing	
3502924440140	2921 18TH AVE S	R2B	R3			
3502924440141	2917 18TH AVE S	R2B	R3			
3502924440142	2913 18TH AVE S	R2B	R3			
3502924440143	2909 18TH AVE S	R2B	R3			
3502924440144	2905 18TH AVE S	R2B	R3			
3502924440148	2904 18TH AVE S	R2B	R3			
3502924440149	2912 18TH AVE S	R2B	R3			
3502924440150	2916 18TH AVE S	R2B	R3			
3502924440151	2922 18TH AVE S	R2B	R3			
3502924440152	2924 18TH AVE S	R2B	R3			
3502924440154	2921 17TH AVE S	R2B	R3			
3502924440155	2917 17TH AVE S	R2B	R3			

Property ID #	Address	Existing Primary Zoning	New Primary Zoning	TP Overlay (Add, Remove, or Keep Existing)	PO Overlay (Add, Remove, or Keep Existing)	IL Overlay (Add, Remove, or Keep Existing)
3502924440156	2913 17TH AVE S	R2B	R3			
3502924440157	2909 17TH AVE S	R2B	R3			
3502924440158	2905 17TH AVE S	R2B	R3			
3502924440161	2800 CEDAR AVE	R6	R5			
3502924440162	2804 CEDAR AVE	R6	R5			
3502924440163	2808 CEDAR AVE	R6	R5			
3502924440164	2810 CEDAR AVE	R6	R5			
3502924440165	2812 CEDAR AVE	R6	R5			
3502924440166	2814 CEDAR AVE	R6	R5			
3502924440167	2818 CEDAR AVE	R6	R5			
3502924440168	2822 CEDAR AVE	R6	R5			
3502924440169	2825 18TH AVE S	R2B	R3			
3502924440170	2821 18TH AVE S	R2B	R3			
3502924440171	2815 18TH AVE S	R2B	R3			
3502924440172	2809 18TH AVE S	R2B	R3			
3502924440173	2801 18TH AVE S	R2B	R3			
3502924440174	1811 28TH ST E	R2B	R3			
3502924440175	2800 18TH AVE S	R2B	R3			
3502924440176	2802 18TH AVE S	R2B	R3			
3502924440177	2806 18TH AVE S	R2B	R3			
3502924440178	2812 18TH AVE S	R2B	R3			
3502924440179	2816 18TH AVE S	R2B	R3			
3502924440180	2818 18TH AVE S	R2B	R3			
3502924440181	2820 18TH AVE S	R2B	R3			
3502924440182	2822 18TH AVE S	R2B	R3			
3502924440183	2821 17TH AVE S	R2B	R3			
3502924440184	2817 17TH AVE S	R2B	R3			
3502924430134	1219 28TH ST E	R2B	R3			
3502924430135	1221 28TH ST E	R2B	R3			
3502924430136	1215 28TH ST E	R2B	R3			
3502924430137	2808 13TH AVE S	R2B	R3			
3502924430138	2812 13TH AVE S	R2B	R3			
3502924430139	1201 28TH ST E	R2B	R3			
3502924430140	1211 28TH ST E	R2B	R3			
3502924430141	1207 28TH ST E	R2B	R3			
3502924430142	2826 14TH AVE S	R2B	R3			
3502924430143	2830 14TH AVE S	R2B	R3			
3502924430144	2833 13TH AVE S	I1	R3			
3502924430146	2835 13TH AVE S	I1	R1A			
3502924430147	2835 12TH AVE S	I1	R1A			
3502924430149	2824 13TH AVE S	I1	R3			
3502924430155	2920 15TH AVE S	R2B	R3			
3502924430156	2924 15TH AVE S	R2B	R3			
3502924430157	2926 15TH AVE S	R2B	R3			
3502924430158	2930 15TH AVE S	R2B	R3			
3502924430159	2932 15TH AVE S	R2B	R3			
3502924430169	2929 14TH AVE S	R2B	R3			
3502924430170	2927 14TH AVE S	R2B	R3			
3502924430171	2923 14TH AVE S	R2B	R3			
3502924430172	2900 BLOOMINGTON AVE	R2B	R5			
3502924430173	2906 BLOOMINGTON AVE	R2B	R5			
3502924430174	2908 BLOOMINGTON AVE	R2B	R5			
3502924430175	2910 BLOOMINGTON AVE	R2B	R5			
3502924430176	2912 BLOOMINGTON AVE	R2B	R5			

Property ID #	Address	Existing Primary Zoning	New Primary Zoning	TP Overlay (Add, Remove, or Keep Existing)	PO Overlay (Add, Remove, or Keep Existing)	IL Overlay (Add, Remove, or Keep Existing)
3502924430177	2914 BLOOMINGTON AVE	R2B	R5			
3502924430178	2916 BLOOMINGTON AVE	R2B	R5			
3502924430179	2917 15TH AVE S	R2B	R3			
3502924430180	2913 15TH AVE S	R2B	R3			
3502924430181	2911 15TH AVE S	R2B	R3			
3502924430182	2907 15TH AVE S	R2B	R3			
3502924430183	2905 15TH AVE S	R2B	R3			
3502924430188	2904 15TH AVE S	R2B	R3			
3502924430189	2908 15TH AVE S	R2B	R3			
3502924430190	2910 15TH AVE S	R2B	R3			
3502924430191	2912 15TH AVE S	R2B	R3			
3502924430192	2914 15TH AVE S	R2B	R3			
3502924430193	2916 15TH AVE S	R2B	R3			
3502924430194	2918 15TH AVE S	R2B	R3			
3502924430195	2919 14TH AVE S	R2B	R3			
3502924430196	2917 14TH AVE S	R2B	R3			
3502924430197	2915 14TH AVE S	R2B	R3			
3502924430198	2913 14TH AVE S	R2B	R3			
3502924430199	2911 14TH AVE S	R2B	R3			
3502924430200	2909 14TH AVE S	R2B	R3			
3502924430204	2900 14TH AVE S	R2B	R3			
3502924430205	2901 14TH AVE S	R2B	R3			
3502924430206	2810 15TH AVE S	R2B	R3			
3502924439000	2810 BLOOMINGTON AVE	R2B	R5			
3502924430211	2800 15TH AVE S	R2B	R3			
3502924430212	2831 14TH AVE S	R2B	R3			
3502924430214	2939 12TH AVE S	C2	R3			
3502924440003	2851 BLOOMINGTON AVE	R2B	R1A			
3502924440004	2853 BLOOMINGTON AVE	R2B	R1A			
3502924440005	2853 16TH AVE S	R2B	R1A			
3502924440007	2828 17TH AVE S	R2B	R3			
3502924440008	2834 17TH AVE S	R2B	R3			
3502924440009	2836 17TH AVE S	R2B	R3			
3502924440010	2840 17TH AVE S	R2B	R3			
3502924440012	2844 17TH AVE S	R2B	R3			
3502924440013	2846 17TH AVE S	R2B	R3			
3502924440015	2845 16TH AVE S	I1	R3			
3502924440016	2841 16TH AVE S	R2B	R3	Remove		
3502924440017	2837 16TH AVE S	R2B	R3			
3502924440018	2833 16TH AVE S	R2B	R3			
3502924440019	2829 16TH AVE S	R2B	R3			
3502924440020	2830 16TH AVE S	R2B	R3			
3502924440021	2834 16TH AVE S	R2B	R3			
3502924440022	2838 16TH AVE S	R2B	R3			
3502924440028	2839 BLOOMINGTON AVE	R2B	R5			
3502924440029	2831 BLOOMINGTON AVE	R2B	R5			
3502924440030	2829 BLOOMINGTON AVE	R2B	R5			
3502924440033	2910 17TH AVE S	R2B	R3			
3502924440034	2914 17TH AVE S	R2B	R3			
3502924440035	2916 17TH AVE S	R2B	R3			
3502924440036	2924 17TH AVE S	R2B	R3			
3502924440037	2923 16TH AVE S	R2B	R3			
3602924330025	2830 20TH AVE S	I3	I2		Keep Existing	
3602924330026	2850 20TH AVE S	I3	I2		Keep Existing	

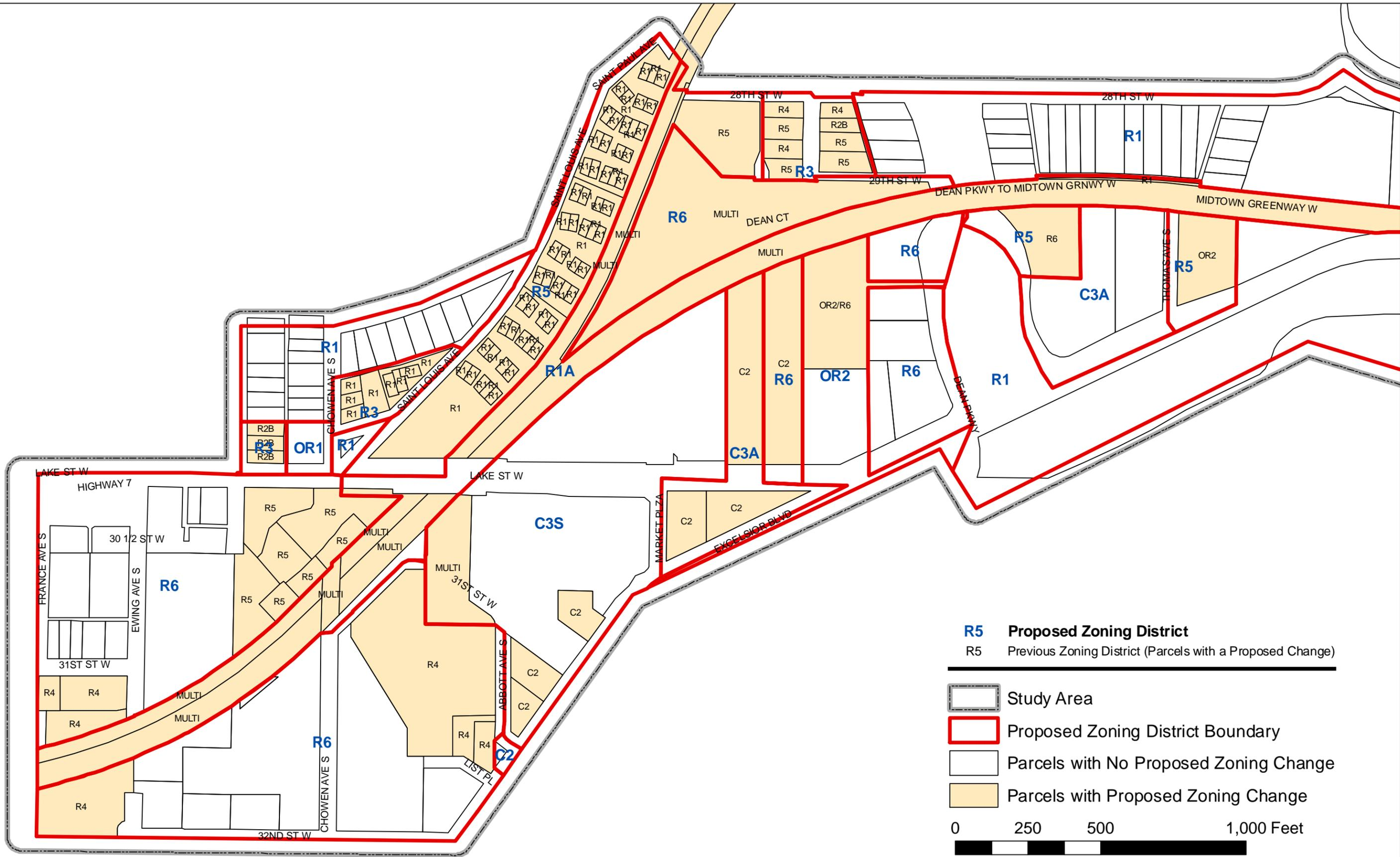
Property ID #	Address	Existing Primary Zoning	New Primary Zoning	TP Overlay (Add, Remove, or Keep Existing)	PO Overlay (Add, Remove, or Keep Existing)	IL Overlay (Add, Remove, or Keep Existing)
3602924330035	28211/2 CEDAR AVE	I1	R5			
3602924330037	1855 28TH ST E	I3	I2			
3602924330038	1851 28TH ST E	I3	I2			
3602924330049	2806 20TH AVE S	I3	I2		Keep Existing	
3602924330052	2837 CEDAR AVE	MULTI	R1A			
3602924410004	2614 31ST AVE S	I2	I2			Add
3602924410005	2618 31ST AVE S	I2	I2			Add
3602924410006	2626 31ST AVE S	I2	I2			Add
3602924410007	2628 31ST AVE S	I2	I2			Add
3602924410008	2632 31ST AVE S	I2	I2			Add
3602924410009	2642 31ST AVE S	I2	I2			Add
3602924410065	2726 30TH AVE S	I1	R2B			
3602924410066	2728 30TH AVE S	I1	R2B			
3602924410072	2745 29TH AVE S	I1	R2B			
3602924410073	2743 29TH AVE S	I1	R2B			
3602924410074	2739 29TH AVE S	I1	R2B			
3602924410075	2735 29TH AVE S	I1	R2B			
3602924410076	2733 29TH AVE S	I1	R2B			
3602924410077	2729 29TH AVE S	R2B	R2B			
3602924410078	2725 29TH AVE S	I1	R2B			
3602924410090	2731 30TH AVE S	I1	R1A			
3602924410091	2725 30TH AVE S	I1	R1A			
3602924410092	2723 30TH AVE S	I1	R4			
3602924410093	2717 30TH AVE S	I1	R4			
3602924410094	2709 30TH AVE S	I1	R4			
3602924410099	2720 30TH AVE S	I2	R4			
3602924410101	2720 31ST AVE S	I2	R4			
3602924410102	2629 30TH AVE S	I2	I2			Add
3602924330053	19471/2 28TH ST E	I3	I2			
3602924330054	2801 CEDAR AVE	I1	R5			
3602924330055	2805 CEDAR AVE	I1	R5			
3602924330056	2813 CEDAR AVE	I1	R5			
3602924330057	2825 CEDAR AVE	MULTI	I2			
3402924430003	2851 1ST AVE S	I2	R1A			
3402924430004	2851 NICOLLET AVE	C3S	R1A			
3502924340040	818 LAKE ST E	C2	C3A		Add	
3502924340131	2830 10TH AVE S	I1	OR3			
3502924340132	2834 10TH AVE S	I1	OR3			
3502924340133	2901 CHICAGO AVE	C3A	C3A		Add	
3502924340134	826 LAKE ST E	C3A	C3A		Add	
3502924349002		C3A	C3A		Add	
3502924340138	1010 LAKE ST E	C3A	C3A		Add	
3502924430154	2933 15TH AVE S	C1	R5	Add		
3602924420065	2701 27TH ST E	I2	R1A			
3602924419000		I2	R1A			
3602924410111	3013 27TH ST E	I2	R1A			
3602924410112	2703 30TH AVE S	I2	R1A			
3602924410110	2708 30TH AVE S	I2	R1A			
3602924420066	2719 27TH ST E	I2	R1A			
3602924429001	2700 27TH AVE S	I2	R1A			
0202824220201	721 LAKE ST E	MULTI	C3A		Add	
0302824110230	3016 4TH AVE S	I1	R3			
2702924330077	1907 LYNDAL AVE S	MULTI	OR2			
0402824319000	3540 HENNEPIN AVE	R5	R3			

Property ID #	Address	Existing Primary Zoning	New Primary Zoning	TP Overlay (Add, Remove, or Keep Existing)	PO Overlay (Add, Remove, or Keep Existing)	IL Overlay (Add, Remove, or Keep Existing)
0402824429001	1413 34TH ST W	R5	R3			
3202924349001	2816 XERXES AVE S	R5	R3			
3302924439000		MULTI	R1A	Remove	Remove	
3302924440034	819 28TH ST W	R5	R3			
3302924440035	815 28TH ST W	R5	R3			
3302924440024	807 28TH ST W	R5	R3			
3302924440023	803 28TH ST W	R5	R3			
3302924440025	809 28TH ST W	R5	R3			
3502924440226	2925 17TH AVE S	R2B	R3			
3502924440225	2929 17TH AVE S	R2B	R3			
3202924340509	3500 LAKE ST W	MULTI	R1A			
3202924439003	3040 LAKE ST W	OR2/R6	OR2			
0402824229002	1805 LAKE ST W	R6	R4			
3402924330045	2901 GRAND AVE	I2	R1A			
3402924330034	29001/2 PLEASANT AVE	I2	R1A			
3402924340069	213 29TH ST W	R2B	R5			
3302924449000	2840 BRYANT AVE S	R6	R5			
3402924430178	2838 STEVENS AVE	I1	R5			
0402824219006	3021 JAMES AVE S	R4	R3			
0402824210038	3017 JAMES AVE S	R4	R3			
3402924430177	2827 1ST AVE S	I1	R5			
3402924340296	2910 PILLSBURY AVE	MULTI	R5			
0302824120146	111 LAKE ST E	C2	C3S			
0302824120147	110 31ST ST E	C2	C3S			
0302824120148	115 LAKE ST E	C2	C3S			
0302824120161	3001 NICOLLET AVE	C2	C3S			
0302824210131	110 31ST ST W	MULTI	R4			
0302824210134	3030 NICOLLET AVE	C2	C3S			
3102923320008	2625 33RD AVE S	I1	I1			Add
3102923320009	2629 33RD AVE S	I1	I1			Add
3102923320010	2635 33RD AVE S	I1	I1			Add
3102923320036	3215 26TH ST E	I2	I2			Add
3102923320038	2637 32ND AVE S	I2	I2			Add
3302924440036	811 28TH ST W	R6	R3			
3302924440054	2820 COLFAX AVE S	R6	R3			
3302924440055	2821 DUPONT AVE S	R6	R5			
3302924440061	2824 COLFAX AVE S	I1	R5			
3302924440062	2828 COLFAX AVE S	I1	R5			
3302924440063	2837 DUPONT AVE S	I1	R5			
3302924440065	2825 DUPONT AVE S	I1	R5			
3502924440023	2840 16TH AVE S	R2B	R3			
3502924440024	2844 16TH AVE S	R2B	R3			
3502924440025	2845 BLOOMINGTON AVE	R2B	R5			
3502924440026	2843 BLOOMINGTON AVE	R2B	R5			
3502924330233	2849 PARK AVE	R6	R1A			
0202824210197	919 LAKE ST E	C2	C3A		Add	
0502824220034	3823 31ST ST W	R4	R6			
3402924330207		I2	R5			
3402924330206	2929 HARRIET AVE	R2B	R5			
3202924349002	3104 LAKE ST W	C2	R6			
3302924440361	2900 ALDRICH AVE S	R6	OR2			
3502924440045	2900 16TH AVE S	R2B	R3			
3502924440046	2908 16TH AVE S	R2B	R3			
3502924440047	2912 16TH AVE S	R2B	R3			

Property ID #	Address	Existing Primary Zoning	New Primary Zoning	TP Overlay (Add, Remove, or Keep Existing)	PO Overlay (Add, Remove, or Keep Existing)	IL Overlay (Add, Remove, or Keep Existing)
3502924440048	2916 16TH AVE S	R2B	R3			
3502924440049	2920 16TH AVE S	R2B	R3			
3502924440050	2924 16TH AVE S	R2B	R3			
3502924440059	2926 16TH AVE S	R2B	R3			
3502924440060	2930 16TH AVE S	R2B	R3			
3602924410012	2927 26TH ST E	I1	R2B			
3602924410013	2921 26TH ST E	R1A	R2B			
3602924410014	2919 26TH ST E	I1	R2B			
3602924410015	2915 26TH ST E	I1	R2B			
3602924410018	2614 30TH AVE S	I1	R2B			
3602924410019	2616 30TH AVE S	I1	R2B			
3602924410020	2618 30TH AVE S	I1	R2B			
3602924410021	2622 30TH AVE S	I1	R2B			
3602924410022	2624 30TH AVE S	I1	R2B			
3602924410023	2628 30TH AVE S	I1	R2B			
3602924410024	2632 30TH AVE S	I1	R4			
3602924410025	2636 30TH AVE S	I1	R4			
3602924410028	2912 27TH ST E	I1	R4			
3602924410029	2641 29TH AVE S	I1	R4			
3602924410030	2637 29TH AVE S	I1	R4			
3602924410031	2633 29TH AVE S	I1	R4			
3602924410032	2629 29TH AVE S	I1	R2B			
3602924410033	2625 29TH AVE S	I1	R2B			
3602924410034	2623 29TH AVE S	I1	R2B			
3602924410035	2619 29TH AVE S	I1	R2B			
3602924410036	2617 29TH AVE S	I1	R2B			
3602924410037	2613 29TH AVE S	I1	R2B			
3602924410038	2609 29TH AVE S	I1	R2B			
3602924410039	2611 29TH AVE S	I1	R2B			
3602924410040	2905 26TH ST E	I1	R2B			
3602924410041	2907 26TH ST E	I1	R2B			
3602924410042	2913 26TH ST E	I1	R2B			
3602924410043	2901 26TH ST E	I1	R2B			
3602924410044	2600 29TH AVE S	I1	R2B			
3602924410045	2821 26TH ST E	I1	R2B			
3602924410046	2817 26TH ST E	I1	R2B			
3602924410047	2608 29TH AVE S	I1	R2B			
3602924410048	2612 29TH AVE S	I1	R2B			
3602924410049	2616 29TH AVE S	I1	R2B			
3602924410050	2620 29TH AVE S	I1	R2B			
3602924410051	2624 29TH AVE S	I1	R2B			
3602924410052	2630 29TH AVE S	I1	R2B			
3602924410053	2634 29TH AVE S	I1	R4			
3602924410054	2636 29TH AVE S	I1	R4			
3602924410055	2640 29TH AVE S	I1	R4			
3602924410056	2644 29TH AVE S	I1	R4			
3602924410057	2621 28TH AVE S	I2	I2			Add
3602924410058	2619 28TH AVE S	I2	I2			Add
3602924410059	2601 28TH AVE S	I2	I2			Add
3602924410097	2642 30TH AVE S	I1	R4			
3602924410100	2600 31ST AVE S	I2	I2			Add
3602924410103	2608 30TH AVE S	I1	R2B			
3602924410104	2724 27TH ST E	I2	I2			Add
3602924410106	2704 29TH AVE S	I2	I2			Add

Property ID #	Address	Existing Primary Zoning	New Primary Zoning	TP Overlay (Add, Remove, or Keep Existing)	PO Overlay (Add, Remove, or Keep Existing)	IL Overlay (Add, Remove, or Keep Existing)
3602924310032	2684 MINNEHAHA AVE	I1	R1A			
3602924429000		I1	R1A		Keep Existing	
3602924410107	2801 27TH ST E	I2	R1A			
3602924410108	2702 29TH AVE S	I2	R1A			
3602924420062	2654 26TH AVE S	I1	R1A			
3302924440329	2841 BRYANT AVE S	R6	R5			
3302924440328	2833 BRYANT AVE S	R6	R5			
3302924440327	2821 BRYANT AVE S	R6	R5			
3302924440326	2813 BRYANT AVE S	R6	R5			
3302924449002	2818 ALDRICH AVE S	R6	R5			
3402924340083	115 29TH ST W	R2B	R5			
3402924340090	117 29TH ST W	R2B	R5			
3502924330004	2849 OAKLAND AVE	I1	R1A			
3502924330064	2850 PARK AVE	MULTI	R1A			
3502924430242	2931 14TH AVE S	R2B	R3			
3502924349000	2929 CHICAGO AVE	C3A	C3A		Add	
3502924340752	1015 28TH ST E	R2B	R5			
3502924330189	2804 CHICAGO AVE	OR2	OR3			
3502924330058	2840 CHICAGO AVE	OR2	OR3			
3502924330190	2828 CHICAGO AVE	OR2	OR3			
3502924330118	723 28TH ST E	OR2	OR3			
3502924330119	727 28TH ST E	OR2	OR3			
3502924330120	731 28TH ST E	OR2	OR3			
3402924449001	2924 4TH AVE S	I1	OR2			
3502924340112	2828 11TH AVE S	I1	R5			
3502924340082	2836 11TH AVE S	I1	R1A			
3502924340087	2827 10TH AVE S	R2B	R5			
3502924340086	2831 10TH AVE S	R2B	R5			
3502924340085	2833 10TH AVE S	R2B	R5			
3502924340084	2837 10TH AVE S	R2B	R5			
3502924340083	2839 10TH AVE S	R2B	R5			
3502924340088	2821 10TH AVE S	R2B	R5			
0202824210077	3012 ELLIOT AVE	C2	C3A		Add	
0202824210078	3016 ELLIOT AVE	R2B	R3			
0202824210079	3020 ELLIOT AVE	R2B	R3			
3302924440123	2911 BRYANT AVE S	I1	OR2			
0302824120162	3031 NICOLLET AVE	C2	C3S			
0202824110112	1527 LAKE ST E	C2	C2		Add	
0202824110242	1545 LAKE ST E	C1	C1		Add	
0202824120254	1501 LAKE ST E	C2	C2		Add	
0202824120255	1507 LAKE ST E	C2	C2		Add	
0202824120256	1509 LAKE ST E	C1	C1		Add	
0202824120277	3016 BLOOMINGTON AVE	C1	C1		Add	
3502924430151	1518 LAKE ST E	C2	C2		Add	
3502924430152	1508 LAKE ST E	C2	C2		Add	
3502924430153	1500 LAKE ST E	C2	C2		Add	
3502924440120	2953 BLOOMINGTON AVE	C1	C1		Add	
3502924440123	1536 LAKE ST E	C4	C4		Add	
3502924440124	1540 LAKE ST E	C1	C1		Add	
3502924440206	1542 LAKE ST E	C1	C1		Add	
3502924440207	1552 LAKE ST E	C4	C4		Add	
3502924440220	1530 LAKE ST E	C1	C1		Add	

Section 2. That Section 521.30 of the above-entitled ordinance be amended by changing the zoning district boundaries so that they follow the centerline of public rights-of-way in a manner identified on maps accompanying the Midtown Greenway Rezoning Study, recommended for approval by the Planning Commission on October 26, 2009.



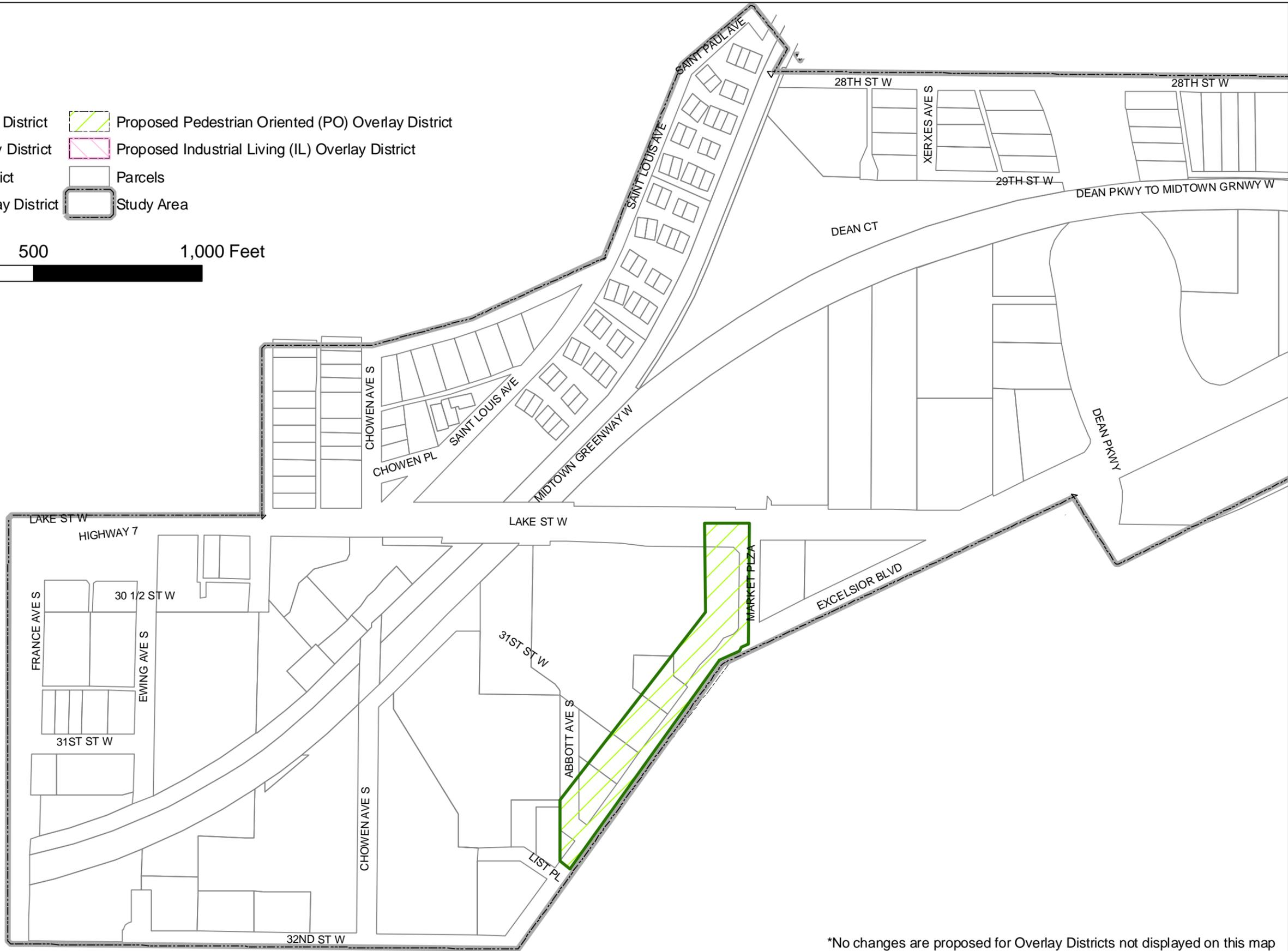

Midtown Greenway Rezoning Study

Proposed Zoning: France Avenue to Thomas Avenue

CPED Staff Recommended Zoning Changes for review by the Minneapolis City Planning Commission: October 1, 2009



- Existing Transitional Parking (TP) Overlay District
- Existing Pedestrian Oriented (PO) Overlay District
- Existing Industrial Living (IL) Overlay District
- Proposed Transitional Parking (TP) Overlay District
- Parcels
- Study Area
- Proposed Pedestrian Oriented (PO) Overlay District
- Proposed Industrial Living (IL) Overlay District



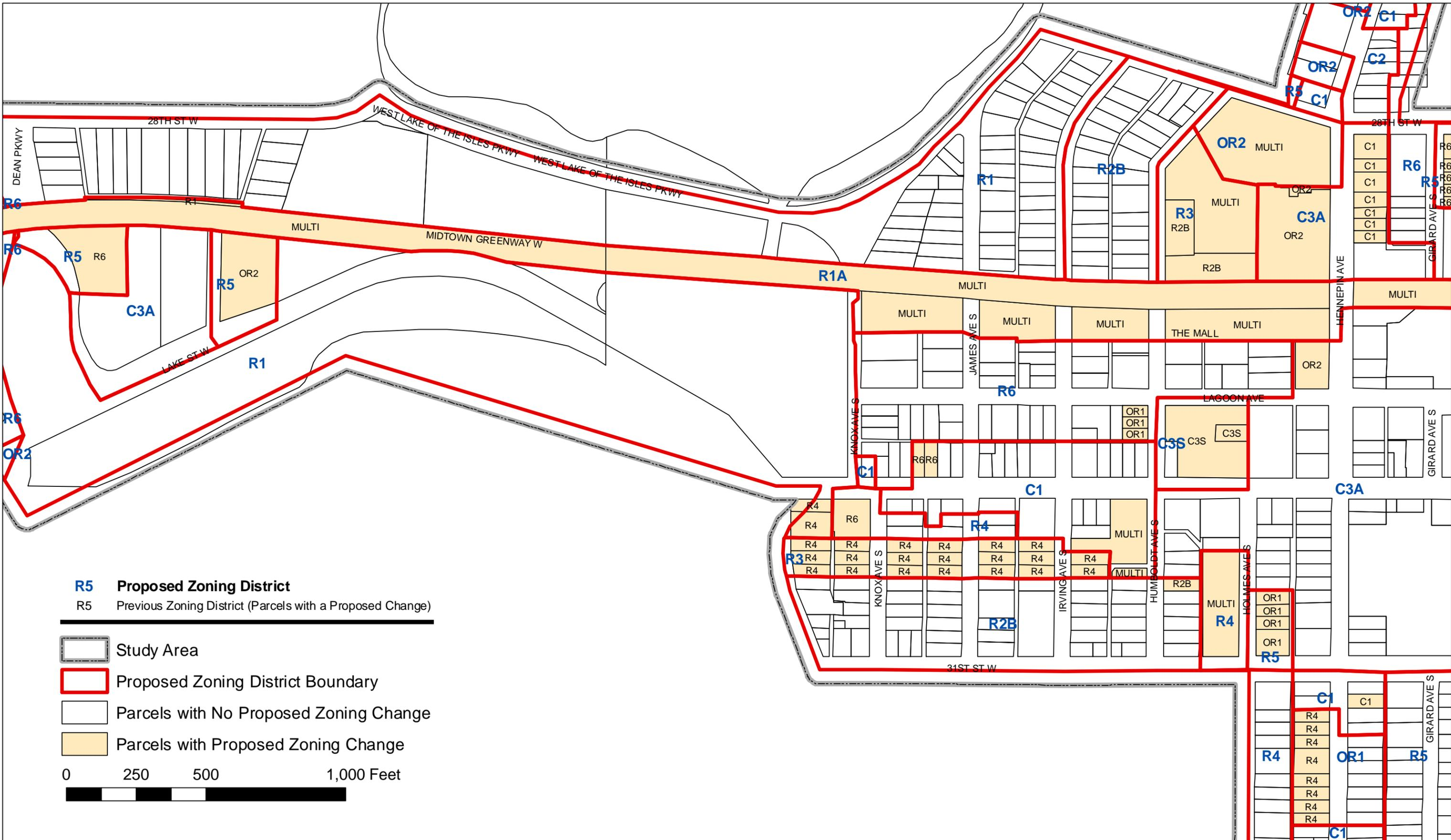
*No changes are proposed for Overlay Districts not displayed on this map

Midtown Greenway Rezoning Study

Existing and Proposed Overlay Districts: France Avenue to Thomas Avenue

CPED Staff Recommended Zoning Changes for review by the Minneapolis City Planning Commission: October 1, 2009



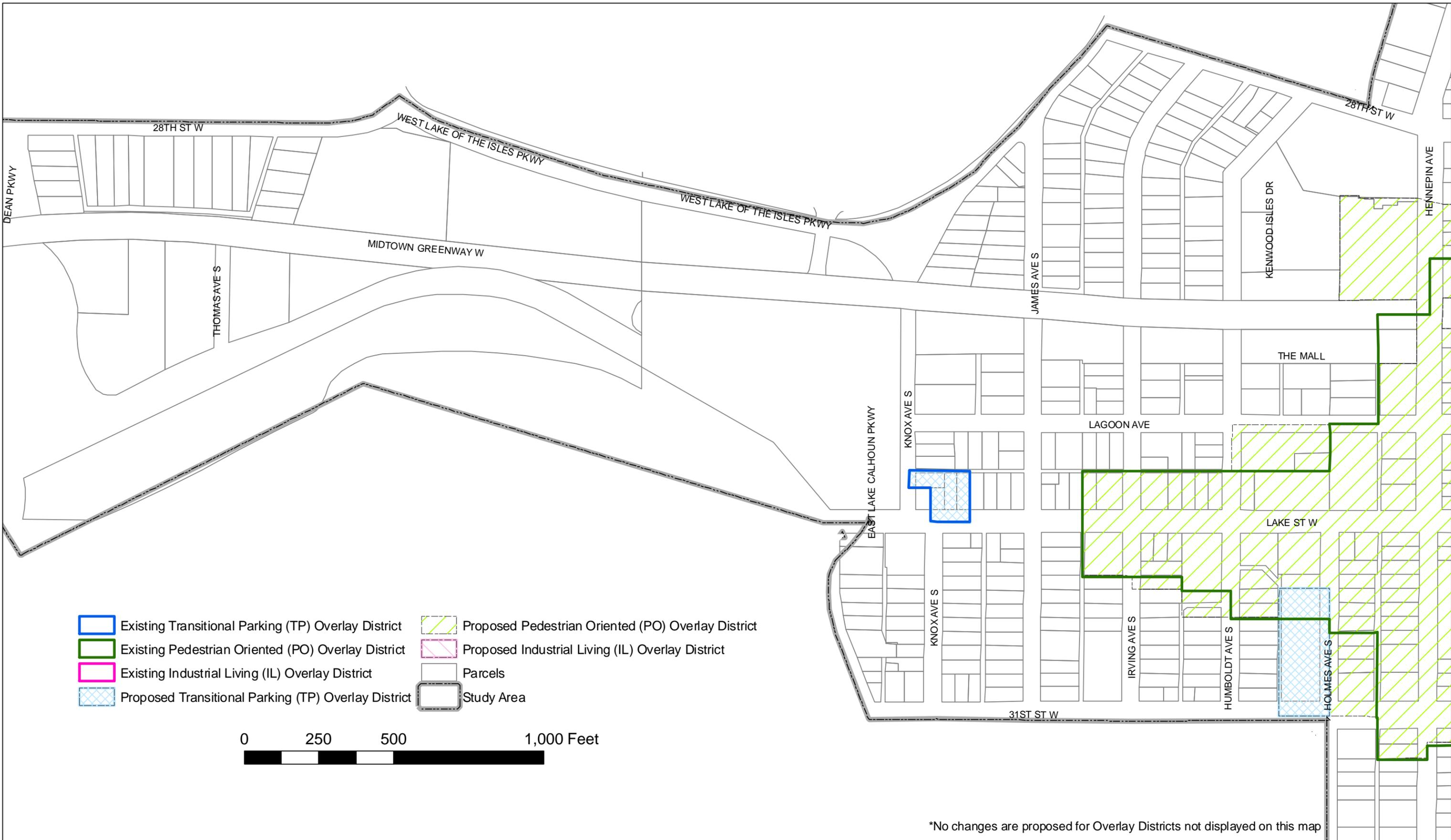


Midtown Greenway Rezoning Study

Proposed Zoning: Thomas Avenue to Hennepin Avenue

CPED Staff Recommended Zoning Changes for review by the Minneapolis City Planning Commission: October 1, 2009



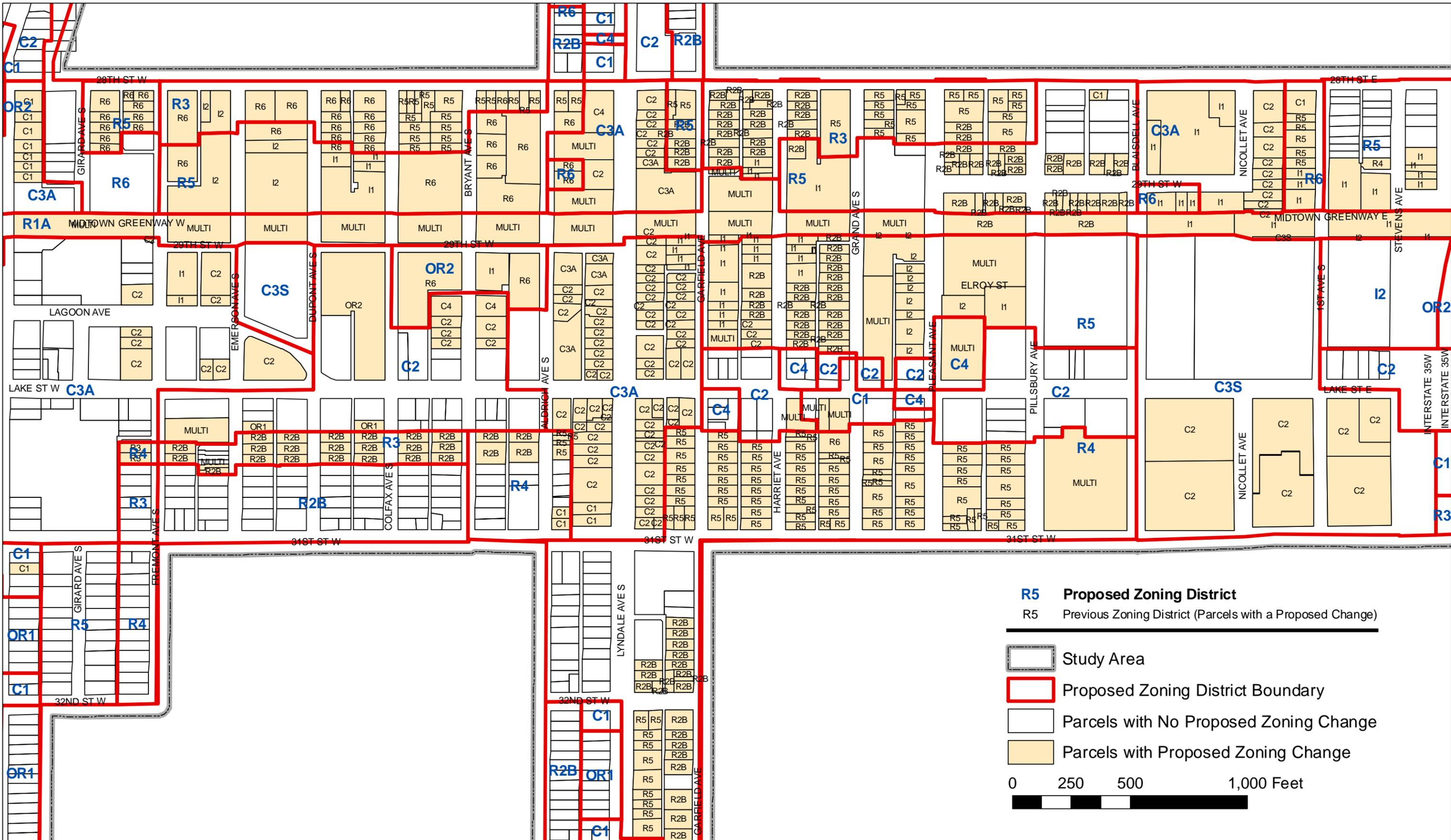


Midtown Greenway Rezoning Study

Existing and Proposed Overlay Districts: Thomas Avenue to Hennepin Avenue

CPED Staff Recommended Zoning Changes for review by the Minneapolis City Planning Commission: October 1, 2009





Midtown Greenway Rezoning Study

Proposed Zoning: Hennepin Avenue to I-35W

CPED Staff Recommended Zoning Changes for review by the Minneapolis City Planning Commission: October 1, 2009





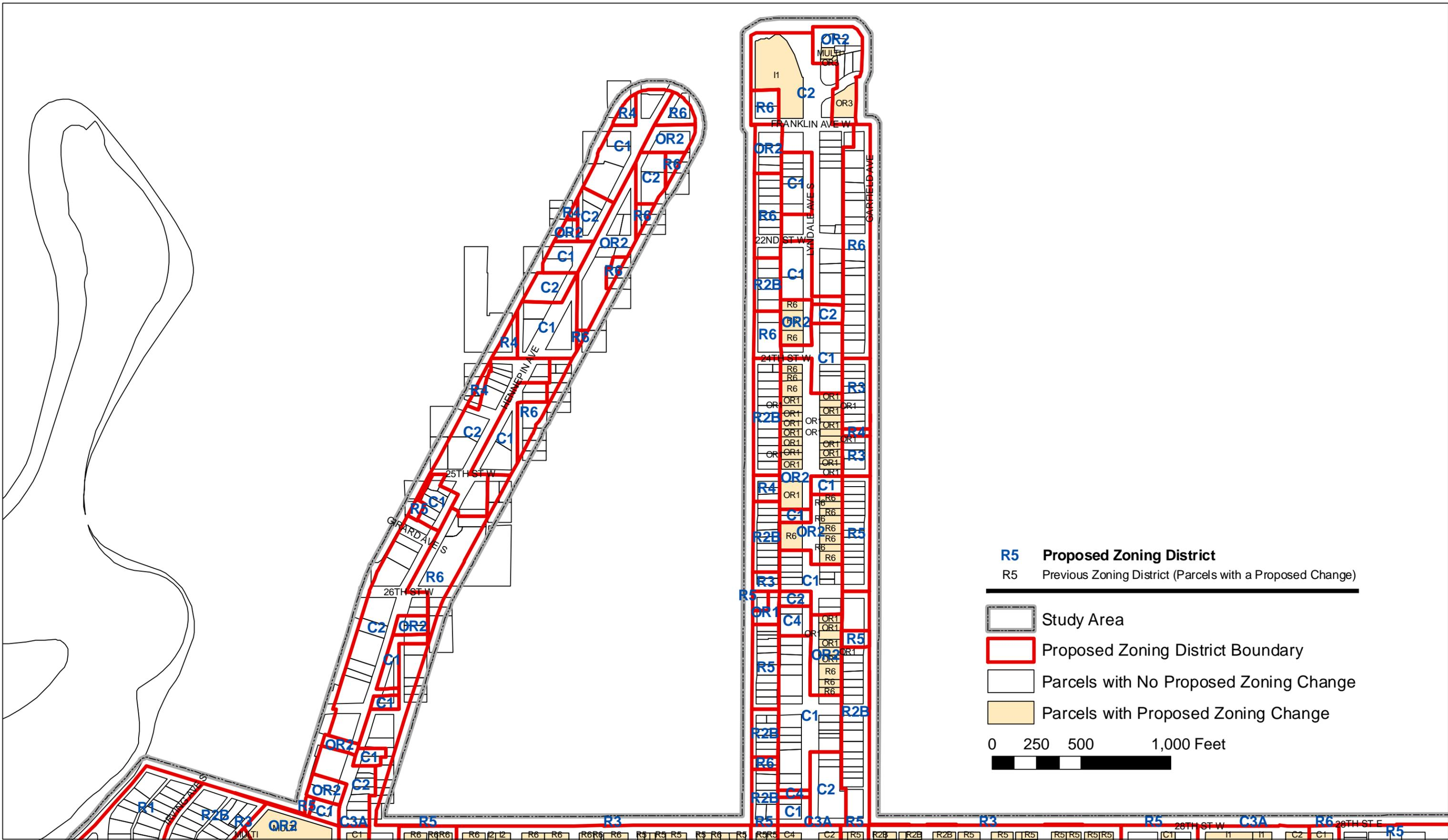
*No changes are proposed for Overlay Districts not displayed on this map

Midtown Greenway Rezoning Study

Existing and Proposed Overlay Districts: Hennepin Avenue to I-35W

CPED Staff Recommended Zoning Changes for review by the Minneapolis City Planning Commission: October 1, 2009



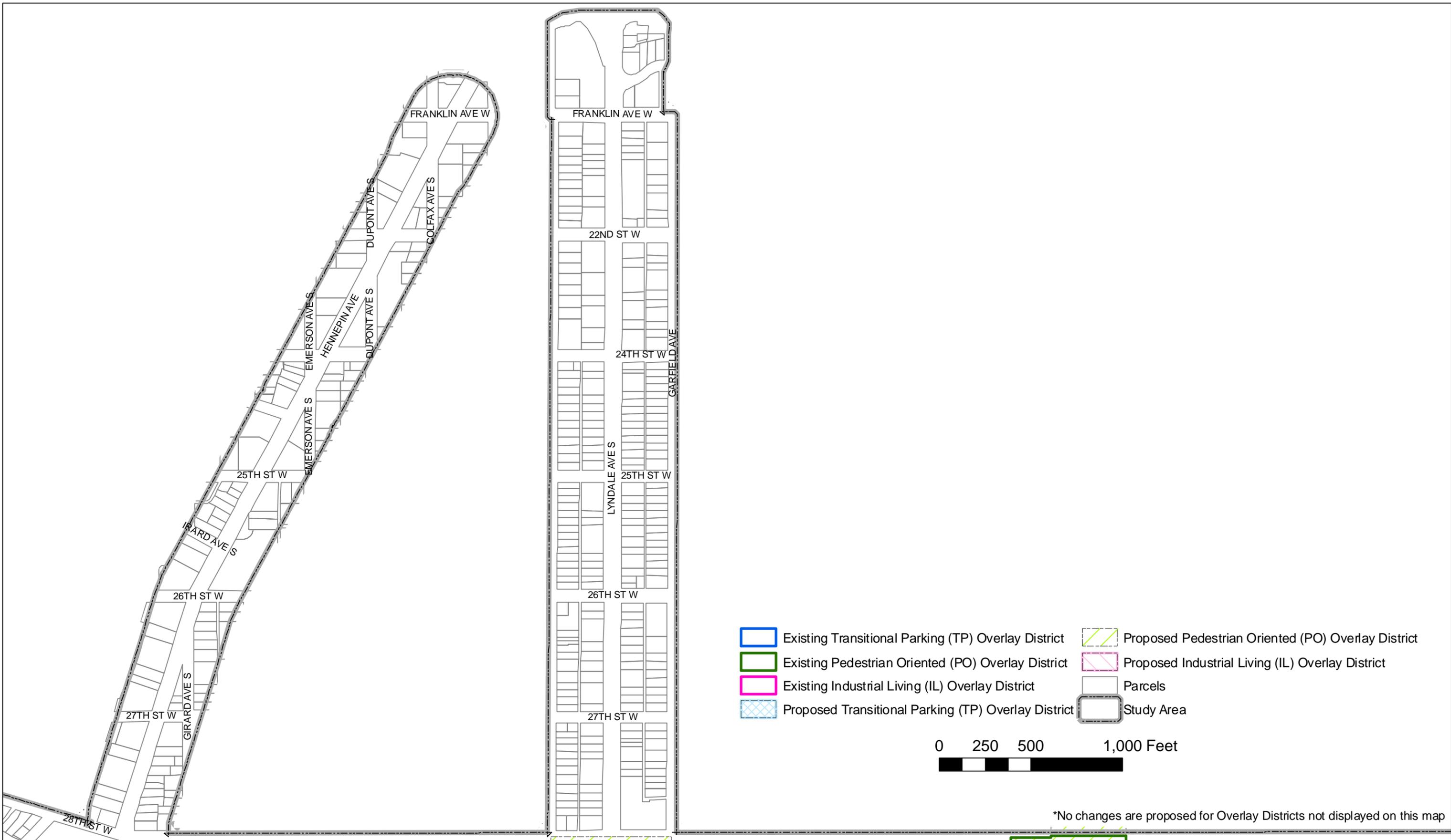


Midtown Greenway Rezoning Study

Proposed Zoning: Hennepin Avenue and Lyndale Avenue (North of 28th Street)

CPED Staff Recommended Zoning Changes for review by the Minneapolis City Planning Commission: October 1, 2009



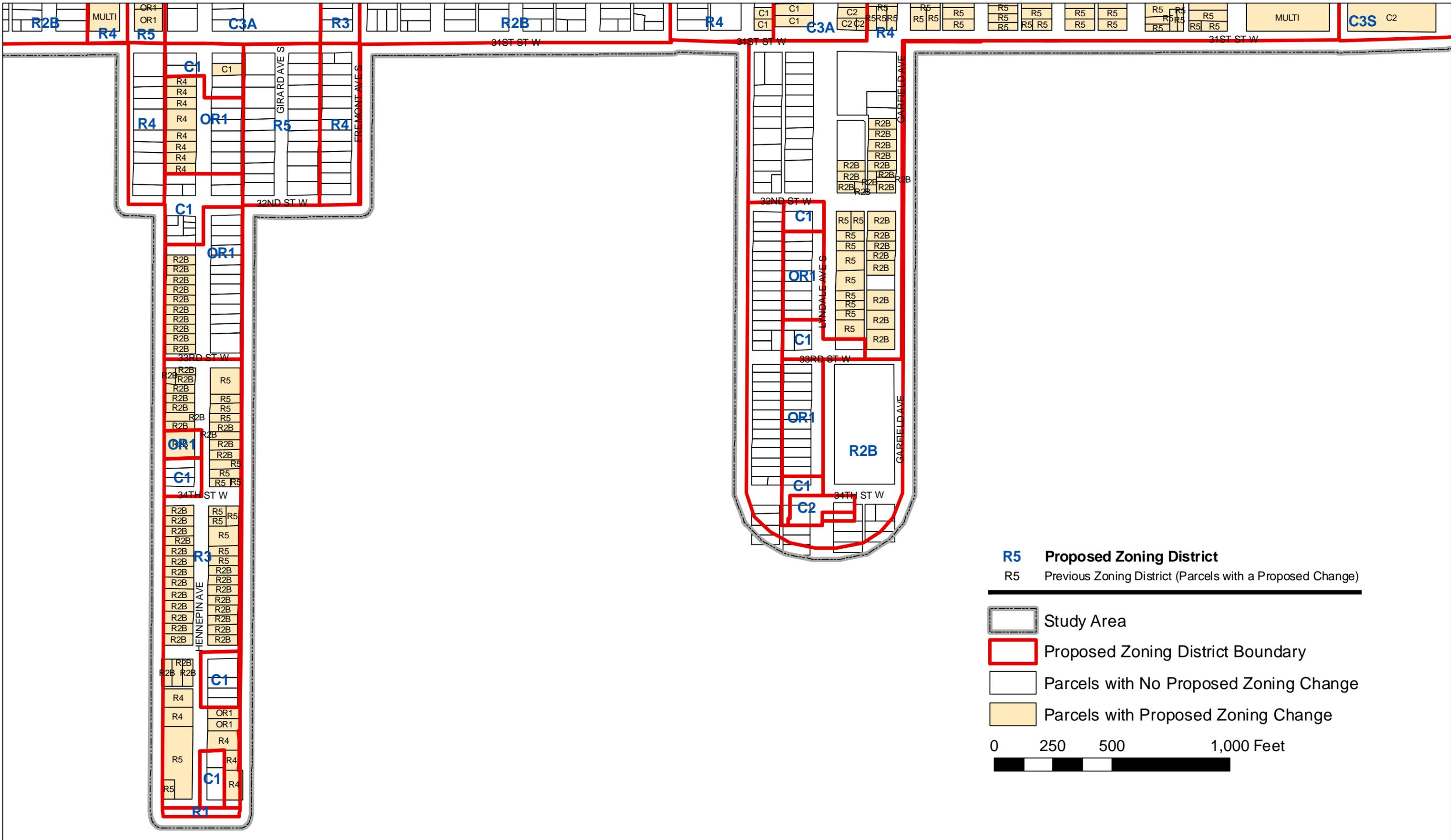


Midtown Greenway Rezoning Study

Existing and Proposed Overlay Districts: Hennepin Avenue and Lyndale Avenue North of 28th Street

CPED Staff Recommended Zoning Changes for review by the Minneapolis City Planning Commission: October 1, 2009



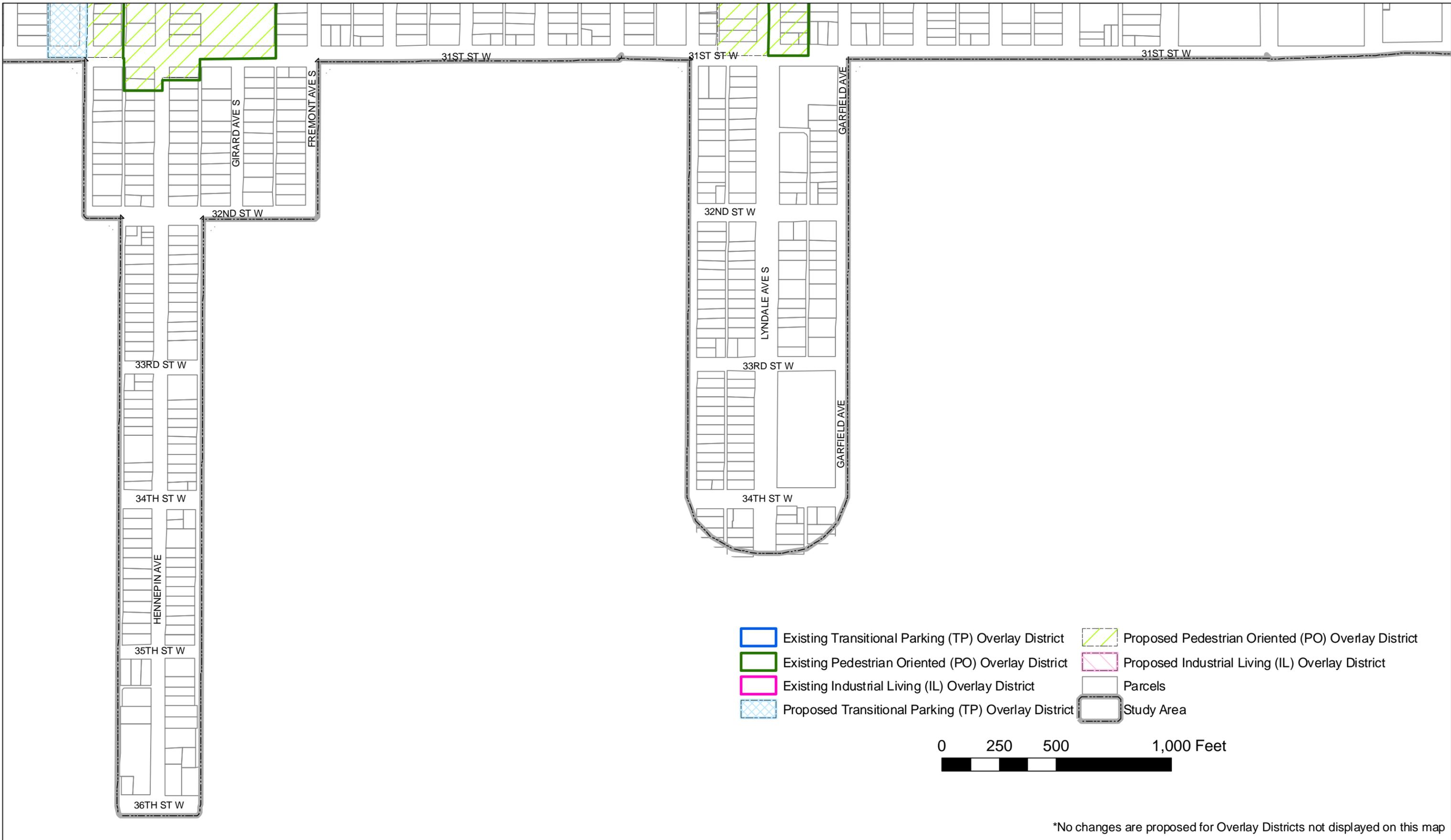


Midtown Greenway Rezoning Study

Proposed Zoning: Hennepin Avenue and Lyndale Avenue (South of 31st Street)

CPED Staff Recommended Zoning Changes for review by the Minneapolis City Planning Commission: October 1, 2009





*No changes are proposed for Overlay Districts not displayed on this map

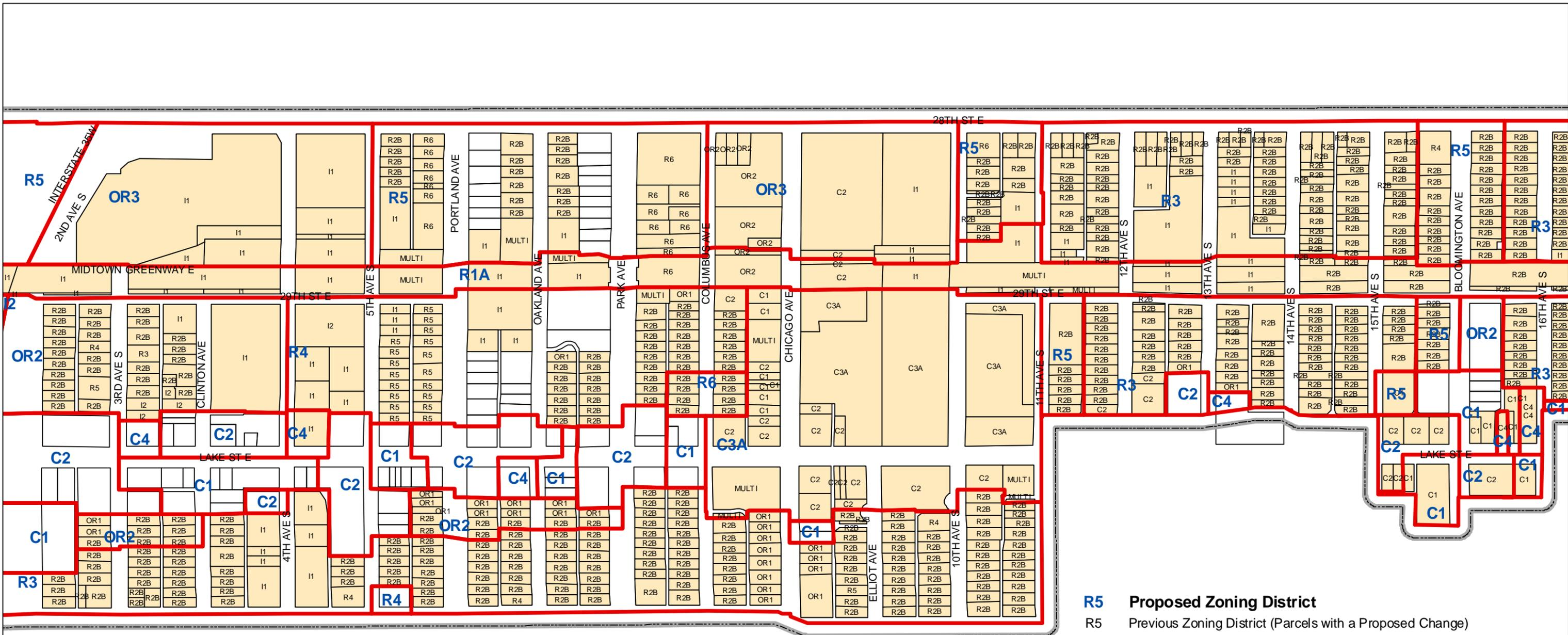


Midtown Greenway Rezoning Study

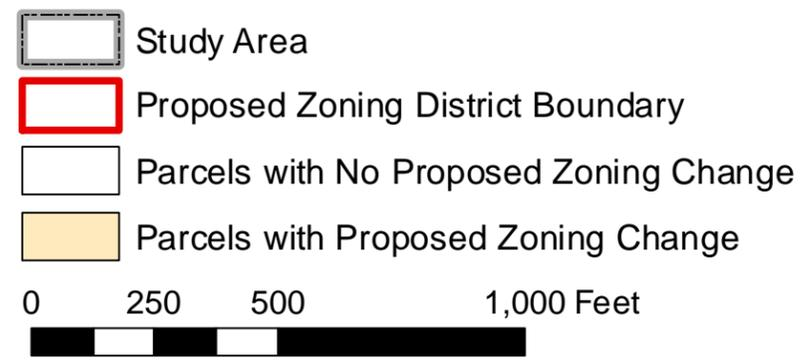
Existing and Proposed Overlay Districts: Hennepin Avenue and Lyndale Avenue South of 31st Street

CPED Staff Recommended Zoning Changes for review by the Minneapolis City Planning Commission: October 1, 2009





R5 Proposed Zoning District
 R5 Previous Zoning District (Parcels with a Proposed Change)



Midtown Greenway Rezoning Study

Proposed Zoning: I-35W to Bloomington Avenue

CPED Staff Recommended Zoning Changes for review by the Minneapolis City Planning Commission: October 1, 2009





- Existing Transitional Parking (TP) Overlay District
- Existing Pedestrian Oriented (PO) Overlay District
- Existing Industrial Living (IL) Overlay District
- Proposed Transitional Parking (TP) Overlay District
- Proposed Pedestrian Oriented (PO) Overlay District
- Proposed Industrial Living (IL) Overlay District
- Parcels
- Study Area



*No changes are proposed for Overlay Districts not displayed on this map



Midtown Greenway Rezoning Study

Existing and Proposed Overlay Districts: I-35W to Bloomington Avenue

CPED Staff Recommended Zoning Changes for review by the Minneapolis City Planning Commission: October 1, 2009

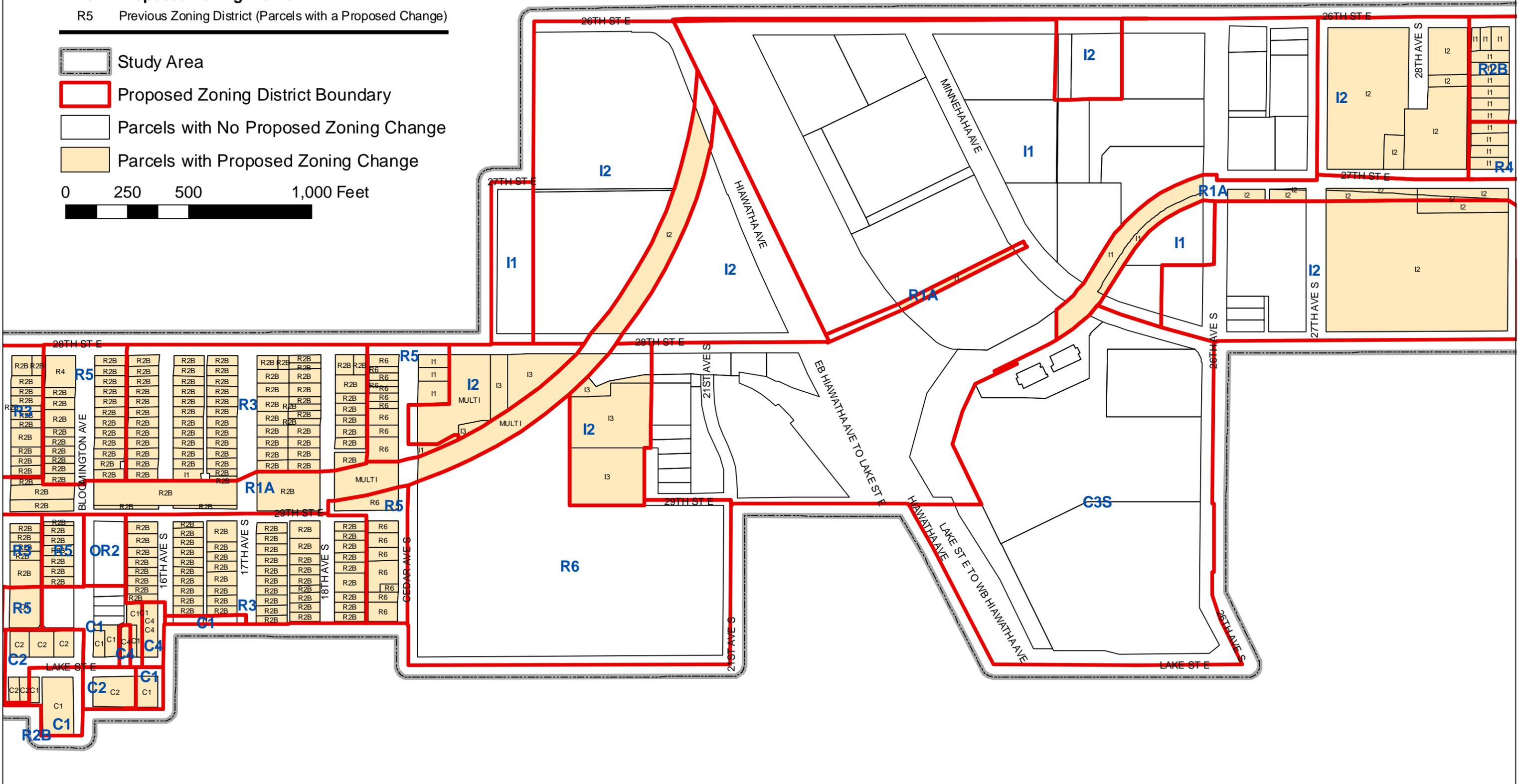


R5 Proposed Zoning District

R5 Previous Zoning District (Parcels with a Proposed Change)

-  Study Area
-  Proposed Zoning District Boundary
-  Parcels with No Proposed Zoning Change
-  Parcels with Proposed Zoning Change

0 250 500 1,000 Feet

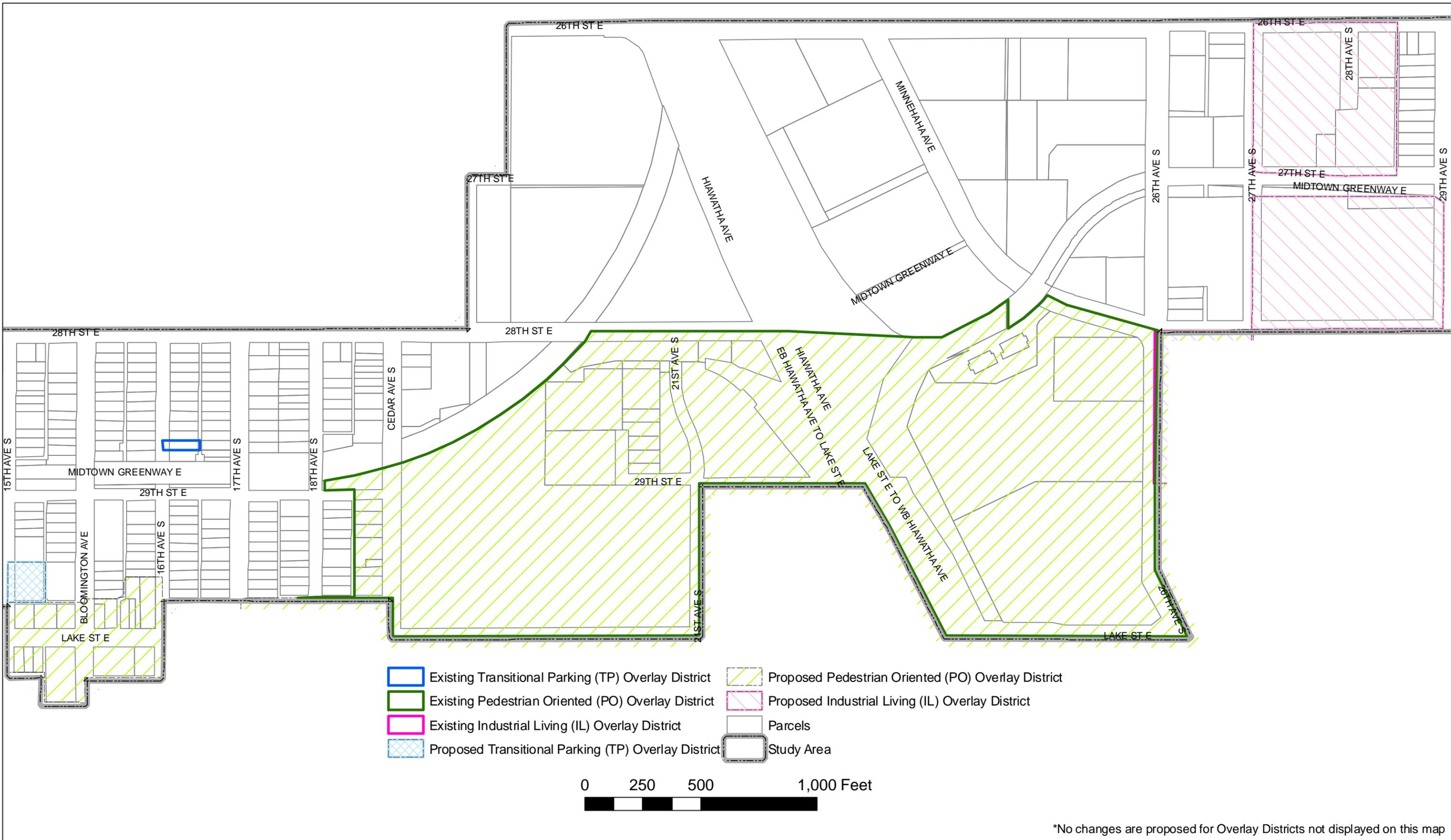


Midtown Greenway Rezoning Study

Proposed Zoning: Bloomington Avenue to 29th Avenue

CPED Staff Recommended Zoning Changes for review by the Minneapolis City Planning Commission: October 1, 2009



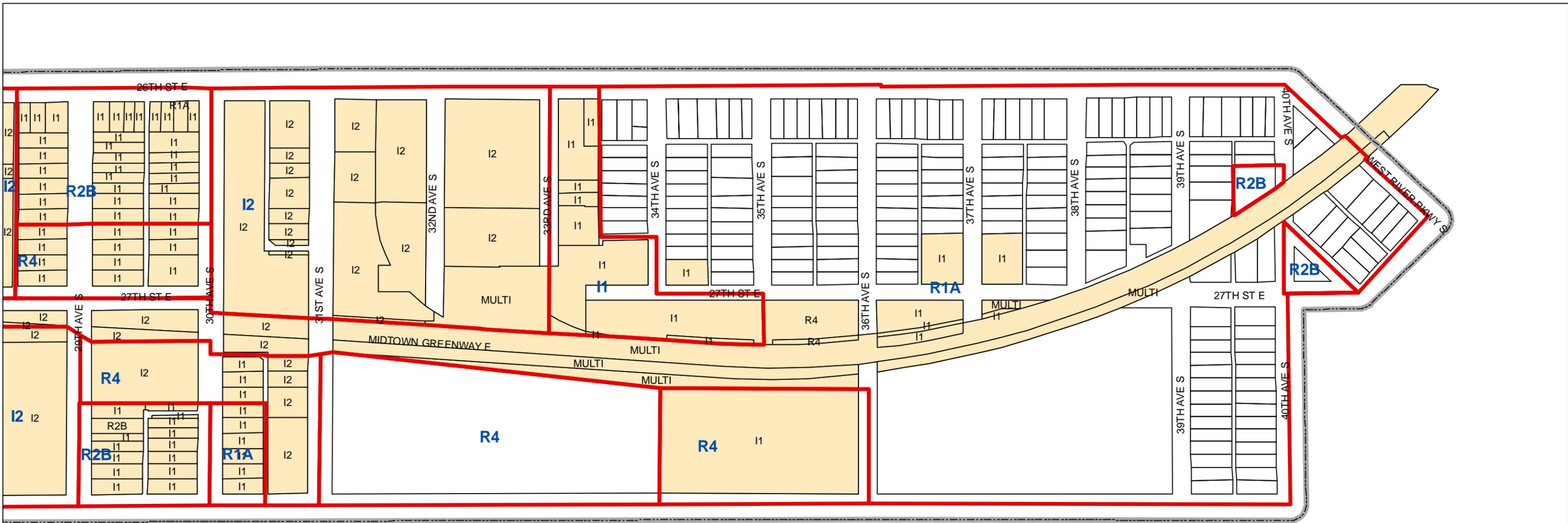


Midtown Greenway Rezoning Study

Existing and Proposed Overlay Districts: Bloomington Avenue to 29th Avenue

CPED Staff Recommended Zoning Changes for review by the Minneapolis City Planning Commission: October 1, 2009





R5 Proposed Zoning District
 R5 Previous Zoning District (Parcels with a Proposed Change)

-  Study Area
-  Proposed Zoning District Boundary
-  Parcels with No Proposed Zoning Change
-  Parcels with Proposed Zoning Change

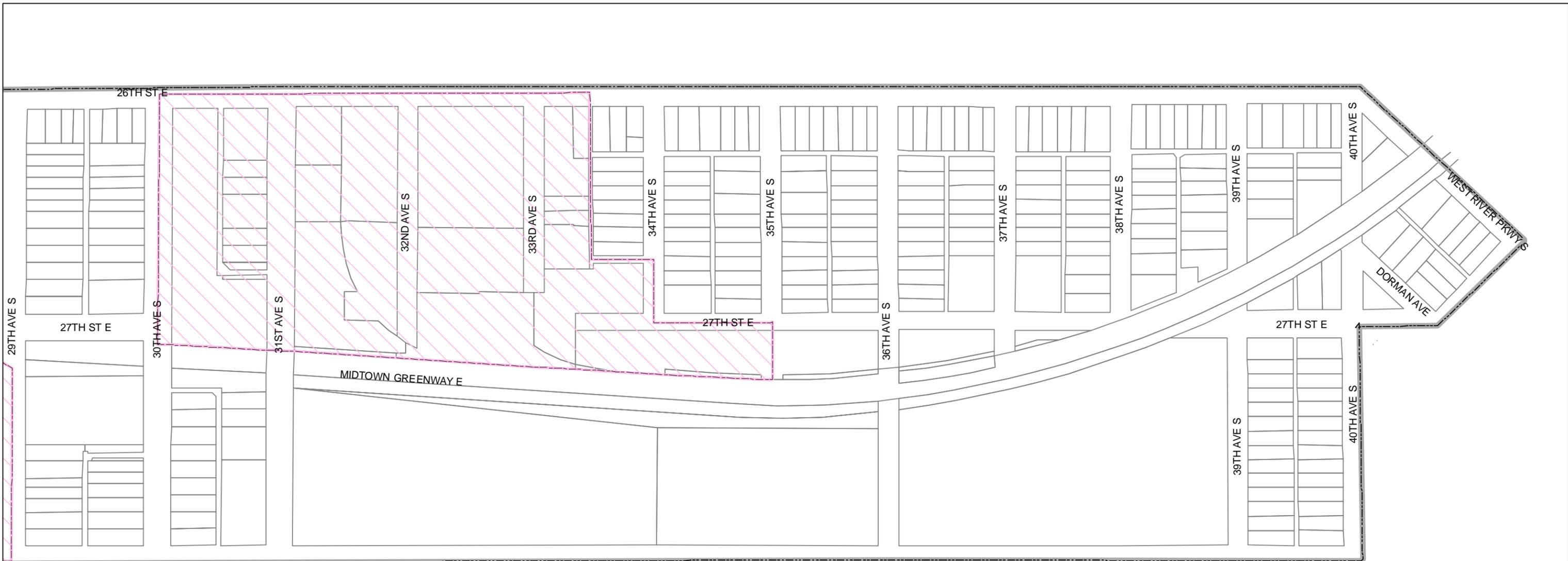


Midtown Greenway Rezoning Study


Proposed Zoning: 29th Avenue to West River Parkway

CPED Staff Recommended Zoning Changes for review by the Minneapolis City Planning Commission: October 1, 2009





- | | | | |
|---|---|---|--|
|  | Existing Transitional Parking (TP) Overlay District |  | Proposed Pedestrian Oriented (PO) Overlay District |
|  | Existing Pedestrian Oriented (PO) Overlay District |  | Proposed Industrial Living (IL) Overlay District |
|  | Existing Industrial Living (IL) Overlay District |  | Parcels |
|  | Proposed Transitional Parking (TP) Overlay District |  | Study Area |



*No changes are proposed for Overlay Districts not displayed on this map

Midtown Greenway Rezoning Study

Existing and Proposed Overlay Districts: 29th Avenue to West River Parkway

CPED Staff Recommended Zoning Changes for review by the Minneapolis City Planning Commission: October 1, 2009

